

MINERAL RESOURCES LIMITED

WODGINA RESOURCE UPDATE

21 March 2017

EXECUTIVE SUMMARY

- Further 55% increase in 18 days for the hard rock Wodgina resource.
- Wodgina resource is now 101MT at 1.29% Li₂O.
- Exploration is continuing on site.

RESOURCE UPDATE FOR THE WODGINA LITHIUM PROJECT

Mineral Resources Limited (ASX: MIN) ("MRL"), are pleased to announce results of recent resampling, infill and resource definition RC drilling at the Wodgina Lithium Project carried out between September 2016 and March 2017.

Widenbar and Associates Pty Ltd ("Widenbar") has reviewed the updated data and produced a new Mineral Resource Estimate as at 21 March 2017. The inferred mineralisation in the "Cassiterite North East" area which was identified and reported on in early March 2017, has been further extended with new drilling results from 104 holes. This has added an extra 36Mt to the previously reported 65Mt resource (refer to MIN ASX announcement dated 17/3/17). The total indicated and inferred Pegmatite Mineral Resource at Wodgina is now 101 Mt at 1.29% Li₂O.

RESOURCE	Cutoff	Tonnes	Li2O	Fe	SnO2	Al2O3	As2O3	Ta2O5	K20	Na2O	SiO2	CaO	S
CLASSIFICATION	Li20%	(Millions)	%	%	%	%	%	%	%	%	%	%	%
INDICATED	0.50	10.93	1.44	1.65	0.03	15.91	0.002	0.03	2.69	3.58	70.58	0.66	0.19
INFERRED	0.50	90.10	1.27	1.92	0.02	15.32	0.002	0.02	2.93	3.52	71.32	0.42	0.08
TOTAL	0.50	101.03	1.29	1.89	0.02	15.38	0.002	0.02	2.90	3.53	71.24	0.45	0.09

Table 1 Wodgina Total Pegmatite Mineral Resource Estimate

Table 2 Cassiterite Pit Area Pegmatite Mineral Resource Estimate

RESOURCE	Cutoff	Tonnes	Li2O	Fe	SnO2	Al2O3	As2O3	Ta2O5	K20	Na2O	SiO2	CaO	S
CLASSIFICATION	Li20%	(Millions)	%	%	%	%	%	%	%	%	%	%	%
INDICATED	0.50	10.93	1.43	1.65	0.03	15.91	0.002	0.03	2.69	3.58	70.60	0.66	0.18
INFERRED	0.50	14.52	1.34	2.97	0.03	15.41	0.003	0.03	2.66	3.33	68.17	0.85	0.17
TOTAL	0.50	25.45	1.38	2.41	0.03	15.62	0.002	0.03	2.67	3.44	69.21	0.77	0.18

Table 3 Cassiterite North East Area Pegmatite Mineral Resource Estimate

RESOURCE	Cutoff	Tonnes	Li2O	Fe	SnO2	Al2O3	As2O3	Ta2O5	K20	Na2O	SiO2	CaO	S
CLASSIFICATION	Li20%	(Millions)	%	%	%	%	%	%	%	%	%	%	%
INFERRED	0.50	75.58	1.26	1.72	0.02	15.30	0.002	0.02	2.98	3.55	71.93	0.34	0.07
TOTAL	0.50	75.58	1.26	1.72	0.02	15.30	0.002	0.02	2.98	3.55	71.93	0.34	0.07



Existing reverse circulation (RC) sample pulps from previous drilling programs at Wodgina have been retrieved from storage and submitted to Nagrom Laboratories for assaying for Li₂O. A total of 3,390 assays have been received.

In addition, geological logging data from 104 new RC drill holes for a total of 24,270m has been received and used in a revised interpretation at the date of this Mineral Resource Estimate; data from 7,947 new assay intervals has been used in the resource calculation.

The mineralisation outlines (with the newly interpreted Cassiterite North East area show in green), new drill hole locations (red) and historic drill hole locations (black) are shown in figure 1 below.

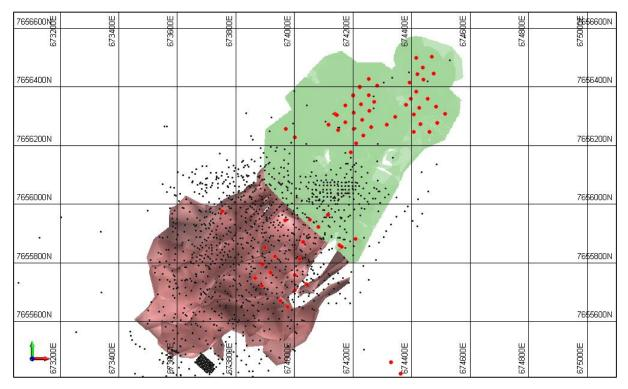


Figure 1 Drill Hole Locations



The locations of samples which were re-assayed for Li_2O are shown in figure 2 below (black), together with the new drill hole sample locations (red).

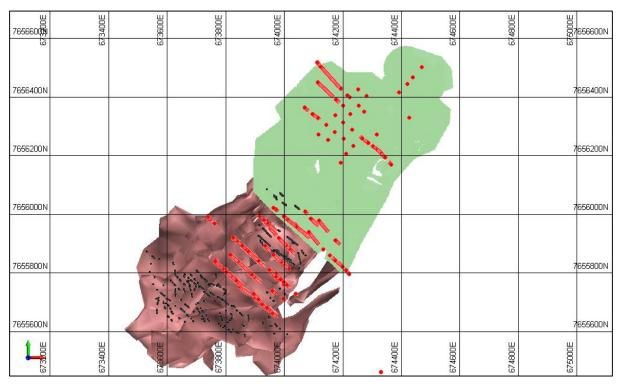
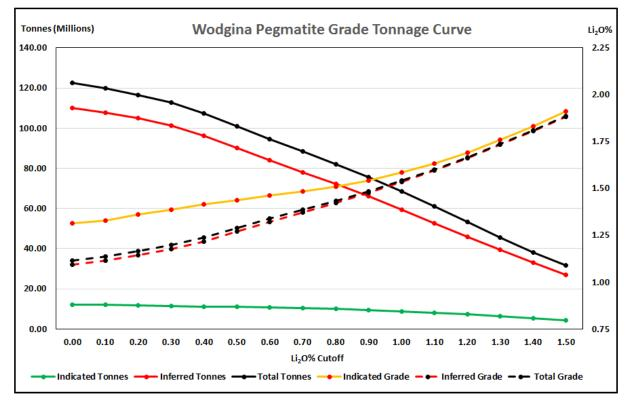


Figure 2 Sample Locations

Figure 3 Wodgina Grade-Tonnage Curve





The Wodgina Pegmatites are contained within the former Wodgina Tantalum and Tin Project, located approximately 109km due south of Port Hedland, in the northwest of Western Australia. The Wodgina tantalum processing plant was operated by Global Advanced Metals (GAM) from 1989 to 2012, and the pegmatites have subsequently been discovered to be rich in lithium in the form of spodumene.

The mining operation extracted tantalum bearing pegmatite ores from the Mount Cassiterite and Tinstone open pits. The ores were crushed, milled and fed into the Wodgina plant's advanced gravity separation plant.

With recent increases in both the demand for and the price of lithium, re-assaying of a limited number of in-situ pegmatite samples indicated the potential viability of the extraction of lithium. It was also noted that some of the pegmatites are known to contain spodumene. Subsequently in March-April 2016, a program was instituted to retrieve as many RC pulp samples as possible from storage at Wodgina and re-assay the pegmatite zones for Li₂O%.

"The pegmatite mined at Mt Cassiterite has the following approximate composition:

- 50% Albite
- 20% K-feldspar
- 15% Spodumene
- 10% Quartz
- 5% Muscovite/Sericite/Zinnwaldite

In addition to minor lepidolite, biotite, fluorite, white beryl and lithium phosphate minerals, with no obvious mineral zoning. The pegmatite is very hard rock, usually fresh at surface, and distinctive in outcrop. K-feldspar and spodumene exist as phenocrysts in a fine-grained (1mm) albite-quartz matrix, which is veined by 10cm thick massive quartz stringers and 1mm thick green sericite-albite veinlets. Texturally the pegmatite is extremely complex, showing evidence of multiple silicification and albitisation events.

QAQC has been carried out by the submission of a series of standards and internal laboratory repeats. Li2O standards represent approximately 1 in 11 samples and laboratory repeats and splits approximately 1 in 10 samples. The QAQC has produced acceptable results.

Database management and validation has been carried out in Micromine 2016 Software; raw Li₂O_ppm data was provided in Excel spreadsheet format by Nagrom Laboratories.

A detailed geological re-interpretation of the pegmatites was carried out by GAM for the Tantalum Mineral Resource Estimate carried out by Cube Consulting in September 2013. Widenbar has subsequently modified this on the basis of the 27 new RC drill holes. An additional 32 holes have been used to define mineralisation outlines at Cassiterite North East, of which 49 currently have assay data available.



The new Li₂O data has been flagged with the existing pegmatite geological interpretation and statistical analysis and variography has been carried out. Assay intervals have been composited to 1m composites. A top cut of 4% Li₂O has been applied to the data.

A Kriging Neighbourhood Analysis study was carried out to optimise parameters for an Ordinary Kriging Resource estimation of Li₂O. Interpolation has been carried out using an unfolding methodology that allows the search ellipses to vary with the changes in dip and plunge of the pegmatite bodies.

The block model has cell sizes of 5m (East) by 10m (North) by 2.5m (RL), with subcells to $1m \times 1m \times 0.5m$. The block model is rotated 41° to align with the strike of the orebody.

Density data has been reviewed and has been assigned as for the previous 2013 tantalum resource model, based on geology and oxidation state. In practice all of the Li₂O mineralised pegmatite remaining after mining is fresh.

Material	Density (t/m ³)
Fill	1.80
Oxide Waste	2.32
Transitional Waste	2.80
Fresh Waste	2.96
Oxide Pegmatite	2.30
Transitional Pegmatite	2.53
Fresh Pegmatite	2.68

Table 2 Density Assignment

Block model validation has been carried out by drill hole plan and section review of data vs model, by statistical comparison and by sectional and plan swathe plots. All validation methods have produced acceptable results.



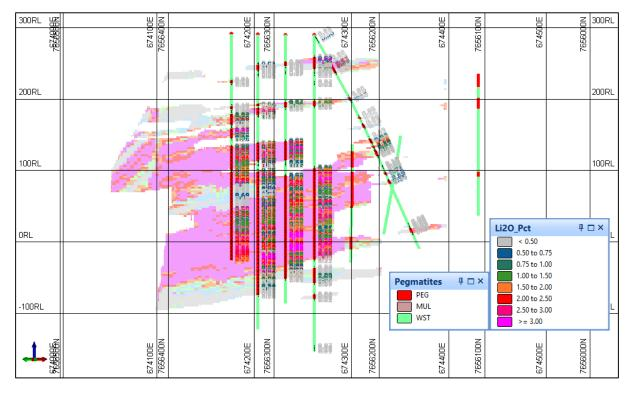
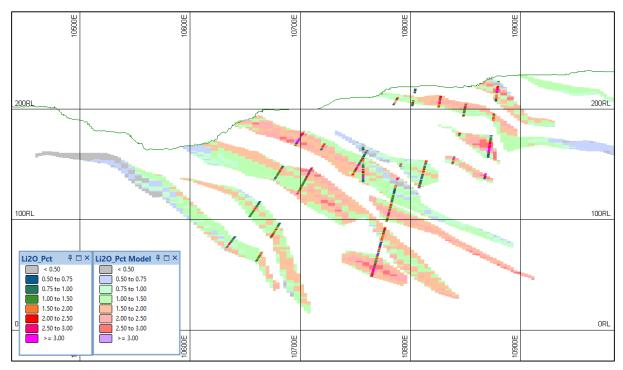


Figure 4 Li₂O Block Model and Data on Section in Centre of Cassiterite North East Area

Figure 5 Li_2O Block Model and Data on Section 20275 North





The Mineral Resource has been classified in the indicated and inferred categories, in accordance with the 2012 Australasian Code for Reporting of Mineral Resources and Ore Reserves (JORC Code). A range of criteria has been considered in determining this classification including:

- Grade and geological continuity
- Data quality
- Drill hole spacing
- Modelling technique, including kriging efficiency, kriging variance, number of informing samples and average distance to samples.

Final classification has resulted in the indicated and inferred areas illustrated below; remaining areas have not been classified but remain as target mineralisation.

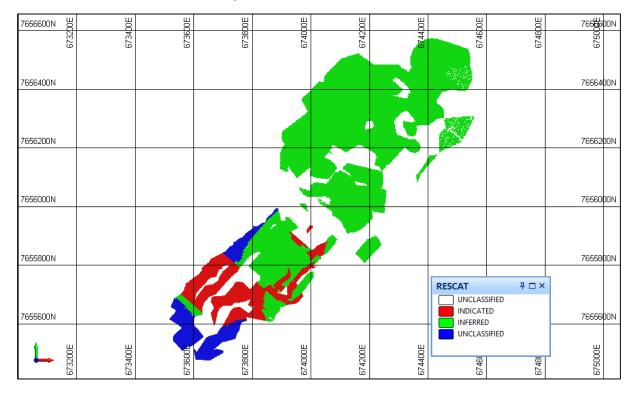


Figure 6 Resource Classification

A qualitative risk assessment review has been carried out on the Mineral Resource Estimate, based on the general approach used by resource estimation practitioners and consultants to indicate in relative terms the level of risk or uncertainty that may exist with respect to resource estimation.

Relative levels of risk have been assessed as generally low, occasionally tending towards moderate with respect to certain aspects of the estimation.



COLLAR TABLE FOR RECENT RESOURCE & EXPLORATION AT THE WODGINA PROJECT

Hole ID	Easting MGA	Northing MGA	MGA RL	Azimuth	Dip	Actual Hole Length (EOH)	Assays Returned
CASSITER	RITE PIT – INFILL RC	DRILLING					
WLRC0001	673978	7655648	229	311	-60	4	Yes
WLRC0002	673977	7655649	230	311	-60	214	Yes
WLRC0003	674002	7655706	236	311	-60	200	Yes
WLRC0004	673952	7655670	230	311	-60	196	Yes
WLRC0005	674040	7655728	239	311	-60	190	Yes
WLRC0006	674329	7655461	230	0	-90	178	Yes
WLRC0007	674363	7655423	229	131	-60	127	Yes
WLRC0008	674002	7655758	237	311	-60	190	Yes
WLRC0009	674114	7655964	230	311	-60	143	Yes
WLRC0010	674017	7655814	234	311	-60	250	Yes
WLRC0011	674082	7655924	221	311	-60	150	Yes
WLRC0012	674029	7655871	229	311	-60	40	Yes
WLRC0012a	674031	7655871	229	311	-60	317	Yes
WLRC0013	673917	7655770	200	311	-60	202	Yes
WLRC0014	673756	7655975	200	311	-70	118	Yes
WLRC0015	673754	7655976	200	131	-70	80	Yes
WLRC0016	673889	7655721	200	311	-60	150	Yes
WLRC0017	673919	7655766	200	311	-75	167	Yes
WLRC0018	673933	7655822	200	311	-60	208	Yes
WLRC0019	673934	7655821	200	311	-80	238	Yes
WLRC0020	673969	7655945	200	312	-60	154	Yes
WLRC0021	673866	7655747	210	311	-60	271	Yes
WLRC0022	673865	7655748	210	311	-50	250	Yes
WLRC0023	673887	7655797	207	311	-60	6	Yes
WLRC0024	673890	7655795	208	311	-60	214	Yes
WLRC0025	673900	7655852	200	311	-60	202	Yes
WLRC0026	674042	7655726	239	311	-80	184	Yes
WLRC0027	674053	7655948	223	311	-45	177	Yes
WLRC0028	674154	7655861	250	311	-60	220	Yes
WLRC0029	674155	7655860	250	0	-90	214	Yes
WLRC0030	674161	7655855	251	131	-60	200	Yes
WLRC0031	674209	7655881	253	311	-60	232	Yes
WLRC0032	674139	7656309	290	311	-60	28	Yes
WLRC0033	674141	7656307	290	311	-60	181	Yes

Hole ID	Easting MGA	Northing MGA	MGA RL	Azimuth	Dip	Actual Hole Length (EOH)	Assays Returned
CASSITERITE N	ORTH EAST RESO						
WLRC0034	674,144	7,656,304	290	0	-90	211	Yes
WLRC0035	674,173	7,656,280	290	0	-90	250	Yes
WLRC0036	674,203	7,656,258	290	0	-90	316	Yes
WLRC0037	674,235	7,656,234	289	0	-90	316	Yes
WLRC0039	674,211	7,656,207	289	0	-90	310	Yes
WLRC0040	674,117	7,656,272	291	0	-90	220.5	Yes
WLRC0041	674,150	7,656,253	290	0	-90	310	Yes
WLRC0042	674,174	7,656,337	291	0	-90	316	Yes
WLRC0043	674,202	7,656,313	290	0	-90	412	Yes
WLRC0044	674,231	7,656,288	290	0	-90	376	Yes



WLRC0045	674,262	7,656,262	289	0	-90	442	Yes
WLRC0046	674,262	7,656,262	289	131	-60	334	Yes
WLRC0047	674,438	7,656,467	266	0	-90	424	Yes
WLRC0048	674,470	7,656,503	263	0	-90	238	Yes
WLRC0049	674,420	7,656,444	272	0	-90	244	Yes
WLRC0050	674,393	7,656,415	274	0	-90	270	Yes
WLRC0051	674,253	7,656,427	289	0	-90	251	Yes
WLRC0052	674,282	7,656,404	289	0	-90	322	Yes
WLRC0053	674,224	7,656,399	290	0	-90	316	Yes
WLRC0054	674,222	7,656,400	290	311	-60	316	Yes
WLRC0055	674,254	7,656,372	289	0	-90	310	Yes
WLRC0056	674,273	7,656,350	289	0	-90	364	Yes
WLRC0057	674,198	7,656,371	291	0	-90	382	Yes
WLRC0058	674,198	7,656,371	291	311	-60	232	Yes
WLRC0059	674,228	7,656,344	290	0	-90	376	Yes
WLRC0060	674,258	7,656,318	290	0	-90	351	Pending
WLRC0061	674,318	7,656,266	288	0	-90	350	Pending
WLRC0063	674,117	7,656,272	291	0	-90	379	Pending
WLRC0064	674,461	7,656,247	275	0	-90	256	Pending
WLRC0065	674,488	7,656,278	274	0	-90	232	Pending
WLRC0066	674,407	7,656,305	275	0	-90	280	Pending
WLRC0067	674,381	7,656,339	275	0	-90	227	Pending
WLRC0068	674,407	7,656,247	276	0	-90	208	Pending
WLRC0069	674488	7656278	274	131	-60	264	Pending
WLRC0070	674461	7656247	275	131	-60	250	Pending
WLRC0071	674483	7656333	273	45	-60	Now drilling	Pending
WLRC0101	674,427	7,656,330	274	0	-90	256	Pending
WLRC0102	674,397	7,656,356	274	0	-90	220	Pending
WLRC0103	674,484	7,656,334	273	0	-90	214	Pending
WLRC0104	674,431	7,656,274	275	0	-90	262	Pending
WLRC0105	674,450	7,656,417	273	0	-90	220	Pending
WLRC0106	674,423	7,656,386	273	0	-90	208	Pending
WLRC0107	674,514	7,656,308	273	0	-90	180	Pending
WLRC0108	674,454	7,656,360	273	0	-90	202	Pending
WLRC0109	674,415	7,656,499	267	0	-90	238	Pending
WLRC0110	674,415	7,656,499	267	311	-60	172	Pending
WLRC0111	674,476	7,656,447	260	0	-90	216	Pending
WLRC0112	674,465	7,656,453	264	131	-60	274	Pending
WLRC0113	674001	7656229	320	0	-90	394	Pending
WLRC0114	673970	7656257	320	221	-70	406	Pending
WLRC0115	673970	7656257	320	41	-60	406	Pending
WLRC0116	674,171	7,656,340	291	311	-60	Now drilling	Pending

*Holes in blue have been completed since the first exploration ASX announcement on 17/02/2017.



For further information:

Bruce Goulds Company Secretary & CFO Mineral Resources Limited T: +61 8 9329 3600 E: <u>bruce.goulds@mineralresources.com.au</u>

COMPETENT PERSON'S STATEMENT

The information in this report that relates to Mineral Resources is based on information compiled by Mr Lynn Widenbar, a Competent Person who is a Member of the Australasian Institute of Mining and Metallurgy. Mr Widenbar is a full time employee of Widenbar and Associates Pty Ltd. Mr Widenbar has sufficient experience that is relevant to the style of mineralisation and type of deposit under consideration and to the activity that is being undertaken to qualify as a Competent Person as defined in the 2012 Edition of the 'Australasian Code for Reporting of Exploration Results, Minerals Resources and Ore Reserves'. Mr Widenbar consents to the inclusion in the report of the matters based on his information in the form and context that the information appears.



JORC Code, 2012 Edition – Table 1

Note: Table 1 relates to historical drilling, sampling and geological data based on information contained in the MRE Report, prepared by Cube Consulting in September, 2013, and recent exploration drilling completed by MRL from September 2016 to March 2017.

Section 1 Sampling Techniques and Data

(Criteria in this section apply to all succeeding sections.)

Criteria	JORC Code explanation	Commentary
Sampling techniques	 Nature and quality of sampling (eg cut channels, random chips, or specific specialised industry standard measurement tools appropriate to the minerals under investigation, such as down hole gamma sondes, or handheld XRF instruments, etc.). These examples should not be taken as limiting the broad meaning of sampling. Include reference to measures taken to ensure sample representivity and the appropriate calibration of any measurement tools or systems used. Aspects of the determination of mineralisation that are Material to the Public Report. In cases where 'industry standard' work has been done this would be relatively simple (eg RC drilling was used to obtain 1 m samples from which 3 kg was pulverised to produce a 30 g charge for fire assay'). In other cases more explanation may be required, such as where there is coarse gold that has inherent sampling problems. Unusual commodities or mineralisation types (eg submarine nodules) may warrant disclosure of detailed information. Drill type (eg core, RC, open-hole hammer, rotary air blast, auger, Bangka, sonic, etc.) and details (eg core diameter, triple or standard tube, depth of diamond tails, face-sampling bit or other type, whether core is oriented and if so, by what method, etc.). 	 Samples have been derived from RC drill hole pulps stored from previous drilling campaigns. Historic RC chip samples were collected at 1m intervals and split with a riffle splitter prior to 2008. RC samples were split with a cone splitter after 2008, to produce a sub-sample of 3-5kg for analysis. Samples have also been collected from the MRL drilling campaign conducted between July 2016 and March 2017 RC – Rig mounted cone splitter used, with samples falling through an inverted cone splitter, splitting the sample in 90/10 ratio. 10% off-split retained in a calico bag. 90% split residue stored on ground. All pegmatite intercepts sampled at 1m intervals plus 2m of adjacent waste sent for lab analysis. Deposits have been sampled by RC drilling. The original database consists of 1,691 holes of which 1,167 holes are RC, 39 holes are diamond and 155 are RAB holes. 330 holes are unknown type. The MRL campaign currently consists of 104 RC holes. Samples for Li₂O analysis were taken from relatively recent Historic RC drill holes.
Drill sample recovery	 Method of recording and assessing core and chip sample recoveries and results assessed. Measures taken to maximise sample recovery and ensure representative nature of the samples. Whether a relationship exists between sample recovery and grade and whether sample bias may have occurred due to preferential loss/gain of fine/coarse material. 	 RC drilling was carried out using a face sampling hammer and a 142mm diameter bit. Sample recoveries for historic RC and diamond drilling are recorded on original logs but are not available in a digital format. Historic sample recoveries are near 100% in the pegmatite, sample loss mainly occurs in shear zones and occasionally on contacts. Most loss is recorded at the start of holes, near collars. MRL recoveries are almost all logged as 80%. There is a low probability of preferential loss of sample having an effect on the grade of pegmatites. RC – Approximate recoveries are recorded as a percentage based on visual and weight estimates of the sample.
Logging	 Whether core and chip samples have been geologically and geotechnically logged to a level of detail to support appropriate Mineral Resource estimation, mining studies and metallurgical studies. Whether logging is qualitative or quantitative in 	 There is no known relationship between sample recovery and grade. All historic holes (diamond & RC) are geologically logged in as much detail as possible. Main rock type is logged and then a secondary rock type if present such as on contacts, mineralisation and any alteration as well as accessory minerals are logged in detail.



	JORC Code explanation	Commentary
	 nature. Core (or costean, channel, etc.) photography. The total length and percentage of the relevant intersections logged. 	 MRL holes are logged for lithology, colour, mineralogy, grain size, texture, alteration, weathering and hardness. Oxidation surfaces and weathering are logged. Diamond holes were orientated and core logged for geotechnical qualities. Chip samples have been logged by qualified Geologists to a level of detail sufficient to support a MRE, mining studies and metallurgical studies. RC – logging was carried out on a metre by metre basis and at the time of drilling. All intervals were logged. Logging is qualitative and quantitative.
Sub- sampling techniques and sample preparation	 If core, whether cut or sawn and whether quarter, half or all core taken. If non-core, whether riffled, tube sampled, rotary split, etc. and whether sampled wet or dry. For all sample types, the nature, quality and appropriateness of the sample preparation technique. Quality control procedures adopted for all subsampling stages to maximise representivity of samples. Measures taken to ensure that the sampling is representative of the in situ material collected, including for instance results for field duplicate/second-half sampling. Whether sample sizes are appropriate to the grain size of the material being sampled. 	 Historic RC chip samples are collected at 1m intervals and split with a riffle splitter prior to 2008. RC samples were split with a cone splitter after 2008, to separate a sub-sample of 3-5kg for analysis. Occasionally the sample was <1kg but generally at near surface positions. When moist or wet ground conditions were experienced in historic drilling, the cyclone was washed out between each sample and run further to ensure no inter-sample contamination. The rig had a dust collection system that involved the injection of water into the sample pipe before the sample reached the cyclone. This water injection prevented fines being lost out of the top of the cyclone. This system was employed to minimise dust fines being released into the atmosphere in the work area and to minimise the possibility of the sample being positively biased by the loss of the lighter minerals such as quartz, feldspar, and mica, thus effectively concentrating the heavier ore minerals such as tantalite. No core RC – Cyclone mounted cone splitter used. RC chips were dried at 100C. All samples below approximately 4kg were totally pulverised in LM5's to nominally 85% passing a 75µm screen. The few samples generated above 4kg were crushed to <6mm and riffle split first prior to pulverisation. The measures taken to ensure the RC sampling is representative of the in situ material collected included the insertion of a duplicate sample at an incidence of 1 in 25. Commercially prepared certified reference materials (CRM) were inserted amongst the drill samples. For RC samples, no formal heterogeneity study has been carried out or nomographed. An informal analysis suggests that the sampling protocols currently in use are appropriate to the mineralisation encountered and should provide representative results. As such sample sizes are considered appropriate.
Quality of assay data and laboratory tests	 The nature, quality and appropriateness of the assaying and laboratory procedures used and whether the technique is considered partial or total. For geophysical tools, spectrometers, handheld XRF instruments, etc., the parameters used in determining the analysis including instrument make and model, reading times, calibrations 	 Li₂O has been assayed by ICP005 at Nagrom Laboratories. The original RC pulps were subject to stringent QAQC and laboratory preparation procedures and are considered reliable for the purposes for which they are being used. Two standards have been submitted at the rate of approximately 1 in 11 samples, and internal



Criteria	JORC Code explanation	Commentary
	 Nature of quality control procedures adopted (eg standards, blanks, duplicates, external laboratory checks) and whether acceptable levels of accuracy (ie lack of bias) and precision have been established. 	 at a rate of 1 in 10. The level of accuracy and precision of the assay determination is considered to be sufficient to form the basis for the resource estimation and is reflected in the Resource classification. The lab QAQC protocols used for the RC drill samples included the insertion of a duplicate sample at an incidence of 1 in 20, one of three types of CRM's at an incidence of 1 in 10. No hand held analytical instruments were used in the field. QAQC data is assessed on import into the database and reported yearly.
Verification of sampling and assaying	 The verification of significant intersections by either independent or alternative company personnel. The use of twinned holes. Documentation of primary data, data entry procedures, data verification, data storage (physical and electronic) protocols. Discuss any adjustment to assay data. 	 Some twinned holes were originally drilled, but there are no twins available for the current Li₂O assays. Primary data was made available in a validated access database that had been previously used for a JORC 2012 compliant MRE. Significant intersections not verified. Sample data is stored using a customised access database using semi-automated or automated data entry. Hard copies of primary data stay in the field during the exploration campaign. To be brought back to the Perth office post campaign for storage. No adjustments were made to the assay data.
Location of data points	 Accuracy and quality of surveys used to locate drill holes (collar and down-hole surveys), trenches, mine workings and other locations used in Mineral Resource estimation. Specification of the grid system used. Quality and adequacy of topographic control. 	 All data used in the estimation was in MGA94; elevation is standardised to AHD. Historic collar locations were surveyed by a real-time differential GPS which achieves an accuracy of ± 0.01m. All down-hole survey data was converted to Wodgina Mine Grid and corrected for magnetic declination. For the 2010 and 2012 RC drilling, all except for a few collapsed holes were gyro surveyed to compare the data. Gyro-derived data was recorded at the surface and 5m intervals downhole to the end of the hole. Ultimately, the gyrosurveyed data was accepted as the most-accurate of the down-hole surveys and this data was adopted into the database to project the drill hole strings. For earlier (pre-2008) RC drilling programs downhole surveying took place using a single shot Eastman down-hole camera, equipped with a "high-dip" compass for all vertical holes. For diamond holes survey shots were taken every 20m and at the end of hole. The RC holes had camera shots taken at either 40m or 50m intervals, as well as the end of hole. All camera shots were taken inside the 6m stainless steel starter rod. Collar positions were recorded using a hand held GPS. Post-drilling collar positions were recorded using a Differential GPS. The majority of holes were drilled vertically with approximately 10 drilled at -60°. The grid system is MGA Zone 51 (GDA94) for horizontal data and AHD (based on AusGeoid09) for vertical data. Topographic control is from Digital Elevation Contours (DEM) 2016 based on 1m contour data.



Criteria	JORC Code explanation	Commentary
Data spacing and distribution	 Data spacing for reporting of Exploration Results. Whether the data spacing and distribution is sufficient to establish the degree of geological and grade continuity appropriate for the Mineral Resource and Ore Reserve estimation procedure(s) and classifications applied. Whether sample compositing has been applied. 	 Drilling for the historic data at the Cassiterite pit is generally on a 25m by 25m grid, with some infill holes drilled as close as 10m by 10m. Drill spacing for the new infill data to test for Li₂O is typically 25m x 25m in Cassiterite pit, There was a 200m gap between the two areas with no Li₂O data. The recent MRL drill program has in-filled the area of missing assays to approximately 50m x 50m. RC holes at Cassiterite NE are generally based on 40m x 40m drill spacing. 93% of the assays are 1m in length; 1m composites have been calculated for resource estimation. The data spacing and distribution is sufficient to establish geological and or grade continuity appropriate for future mineral resource and classifications to be applied. RC samples are composited to 1m through the mineralisation and two metres either side.
Orientation of data in relation to geological structure	 Whether the orientation of sampling achieves unbiased sampling of possible structures and the extent to which this is known, considering the deposit type. If the relationship between the drilling orientation and the orientation of key mineralised structures is considered to have introduced a sampling bias, this should be assessed and reported if material. 	 More than half the historic holes are drilled vertical and the rest varies between -50° and -80°, drilled to the east and west. The mineralised pegmatites are predominantly interpreted to be a series of flat to shallow west and east dipping lenses (on the Wodgina local grid). Holes have been orientated accordingly to intersect the mineralised pegmatites perpendicular where possible. A set of near vertical pegmatites interpreted in the western margin of the deposit have been less optimally drilled and the classification reflects this. The orientation of sampling is designed to be perpendicular to the main mineralisation trends where possible. MRL holes are predominantly drilled at -60° or -90° so as to intersect the local pegmatites at approximately right angles. The orientation achieves unbiased sampling of all possible mineralisation and the extent to which this is known.
Sample security	The measures taken to ensure sample security.	 The historic RC samples were sourced on site from storage containers. Sample security is not considered an issue. RC – All samples are bagged in numbered calico bags, grouped into larger tied polyweave bags, and placed in a large bulka bag with a sample submission sheet. The bulka bags are transported via freight truck to Perth, with consignment note and receipted by external laboratory (NAGROM). All sample submissions are documented and all assays are returned via email. Sample pulp splits are stored in MRL facilities.
Audits or reviews	The results of any audits or reviews of sampling techniques and data.	 Sampling procedures have been reviewed as part of the current MRL process and are considered adequate by the Competent Person. All recent sample data has been reviewed internally by MRL Geologists. No external audits have been carried out on the sample data.



Section 2 Reporting of Exploration Results

(Criteria listed in the preceding section also apply to this section.)

Criteria	JORC Code explanation	Commentary
Mineral tenement and land tenure status	 Type, reference name/number, location and ownership including agreements or material issues with third parties such as joint ventures, partnerships, overriding royalties, native title interests, historical sites, wilderness or national park and environmental settings. The security of the tenure held at the time of reporting along with any known impediments to obtaining a licence to operate in the area. 	 The drilling is located on M45/50-I and M45/365-I held in the name of Wodgina Lithium a 100% subsidiary of MRL. M45/50-I is not up for renewal until 2026 and M45/365-I is not up for renewal until 2030. The tenements were previously wholly owned by Global Advanced Metals Wodgina Pty Ltd (formerly Talison Wodgina Pty Ltd). Wodgina is located wholly within Mining Licence M45/50, M45/353, M45/383 & M45/887. The tenements are within the Karriyarra native title claim and are subject to the Land Use Agreement dated March 2001 between the Karriyarra People and Gwalia Tantalum Ltd (now Global Advanced Metals & superceded by Wodgina Lithium). The tenement is in good standing and no known impediments exist.
Exploration done by other parties	Acknowledgment and appraisal of exploration by other parties.	 The original proponent of the project, Pan West Tantalum Pty Ltd, began mining and processing tantalite ore at Wodgina in August 1989, from the Wodgina open pit. Drilling at Mt Cassiterite has been carried out by a number of different drilling contractors and by a variety of different methods over the years. Drilling carried out by the Pan West JV included 3,825m of air track; 1,145m of RC drilling and 204m of diamond drilling. Since Sons of Gwalia Ltd purchased the project in 1995, six development-drilling programs have been completed at Mt Cassiterite. The first, in 1996, involved a track mounted RC rig completing a 3,464m drilling program, a resource extension program during 1998-99 comprised 17,586m of RC drilling and 2,225m of diamond drilling, a further resource extension program in 2001 comprised 18,694m of RC drilling, A RC infill-drilling program in Mt Tinstone area was commenced in February 2002 and totalled 5,432m, further resource drilling was conducted in 2002/03 consisting of 12,805m of RC drilling, as a result of this program, an infill-drilling program was carried out which targeted the East Ridge mining area, which totalled 2,948m. Additional resource drilling, completed in March 2004, consisted of 3,866m RC drilling and later infill-drilled for a total of 12,930m. MRL has carried out RC drilling of 104 holes between September 2016 and March 2017 for a total of 20,418m. 59 of these holes for a total of 13,753m have assay data at the date of this MRE. All exploration during the current reporting period was carried out by MRL.
Geology	Deposit type, geological setting and style of mineralisation.	 The 3600-2800Ma North Pilbara basement terrane consists of a series of ovoid multiphase granitoid-gneiss domes bordered by sinuous synformal to monoclinal greenstone belts. The Wodgina Greenstone Belt is a north to northeast plunging synclinal structure 25km long and 5km wide, preserved as a roof pendant



Criteria	JORC Code explanation	Commentary
		 separating the Yule and Carlindi granitoid complexes. It is composed principally of interlayered mafic and ultramafic schists and amphibolite, with subordinate komatiite, clastic sediments, BIF and chert. The komatilitic and metasedimentary units within the Wodgina area are tentatively correlated to the Kunagunarrina and Leilira Formations respectively. Archean volcanic activity and sedimentation was followed by the intrusion of Archean granitic batholiths with consequent deformation and metamorphism of the sequence. Late stage granitic intrusions resulted in the emplacement of simple and complex pegmatite sills and barren quartz veins. The Wodgina pegmatite district contains a number of prospective pegmatite groups, including the Wodgina Deposit. The Wodgina lithium mineralisation is hosted within a number of sub-parallel, sub-horizontal, northeast trending pegmatite intrusive bodies which base of the massive pegmatite apparently with a dip at between 5° to 30° to the west-southwest. At this time individual pegmatites vary in strike length from approximately 200m to 400m. The thinner near surface pegmatites vary from 10m to 30m in thickness, but vary locally from less than 2m to up to 35m thick. The massive basal pegmatite varies from 120m to 200m thick. The pegmatites intrude the mafic volcanic and metasedimentary host rocks of the surrounding greenstone belt. The lithium in the Cassiterite Pit and shallower pegmatites occurs as 10 - 30 cm long grey-white spodumene crystals within medium grained pegmatites contacts. Some zoning of the pegmatites parallel to the contacts is observed, with higher concentrations of spodumene is distributed within fine-grained quartz, feldspar, spodumene and muscovite matrix.
Drill hole Information	 A summary of all information material to the understanding of the exploration results including a tabulation of the following information for all Material drill holes: easting and northing of the drill hole collar elevation or RL (Reduced Level – elevation above sea level in metres) of the drill hole collar dip and azimuth of the hole down hole length and interception depth hole length. If the exclusion of this information is justified on the basis that the information is not Material and this exclusion does not detract from the understanding of the report, the Competent Person should clearly explain why this is the 	 The assets of the Wodgina Tantalum Project have been held in a private equity entity since August 2007. As a result exploration results for the Wodgina Project have not been made public since that time. Collar details attached.



Criteria	JORC Code explanation	Commentary
	case.	
Data aggregation methods	 In reporting Exploration Results, weighting averaging techniques, maximum and/or minimum grade truncations (eg cutting of high grades) and cut-off grades are usually Material and should be stated. Where aggregate intercepts incorporate short lengths of high grade results and longer lengths of low grade results, the procedure used for such aggregation should be stated and some typical examples of such aggregations should be shown in detail. The assumptions used for any reporting of metal equivalent values should be clearly stated. 	 Reported exploration results are uncut. Reported aggregate Li₂O intercepts based on geological intervals of continuous pegmatite greater than or equal to 2m. Reported aggregate Li₂O intercept grades are a weighted average based on assay interval length.
Relationship between mineralisation widths and intercept lengths	 These relationships are particularly important in the reporting of Exploration Results. If the geometry of the mineralisation with respect to the drill hole angle is known, its nature should be reported. If it is not known and only the down hole lengths are reported, there should be a clear statement to this effect (eg 'down hole length, true width not known'). 	 Apparent thickness as down hole length is reported.
Diagrams	 Appropriate maps and sections (with scales) and tabulations of intercepts should be included for any significant discovery being reported These should include, but not be limited to a plan view of drill hole collar locations and appropriate sectional views. 	 Appropriate maps and diagrams are included in the body of the MRE Report.
Balanced reporting	 Where comprehensive reporting of all Exploration Results is not practicable, representative reporting of both low and high grades and/or widths should be practiced to avoid misleading reporting of Exploration Results. 	All holes related to the Wodgina drilling program are reported here.
Other substantive exploration data	 Other exploration data, if meaningful and material, should be reported including (but not limited to): geological observations; geophysical survey results; geochemical survey results; bulk samples – size and method of treatment; metallurgical test results; bulk density, groundwater, geotechnical and rock characteristics; potential deleterious or contaminating substances. 	No other meaningful data to report.
Further work	 The nature and scale of planned further work (eg tests for lateral extensions or depth extensions or large-scale step-out drilling). Diagrams clearly highlighting the areas of possible extensions, including the main geological interpretations and future drilling areas, provided this information is not commercially sensitive. 	 Exploration drilling is ongoing. As part of the main document.



Section 3 Estimation and Reporting of Mineral Resources

(Criteria listed in section 1, and where relevant in section 2, also apply to this section.)

Criteria	JORC Code explanation	Commentary
Database integrity	 Measures taken to ensure that data has not been corrupted by, for example, transcription or keying errors, between its initial collection and its use for Mineral Resource estimation purposes. Data validation procedures used. 	 The historic database has been previously validated for a JORC 2012 compliant MRE. The database has also been reviewed and validated using Micromine software. Raw assay files provided digitally by the laboratory have been used and imported. The MRL drilling data has been captured using MRL's standardised database procedures. No database issues have been noted.
Site visits	 Comment on any site visits undertaken by the Competent Person and the outcome of those visits. If no site visits have been undertaken indicate why this is the case. 	The Competent Person visited site on 22nd February 2017, and reviewed geology in the Cassiterite Pit, RC drilling, sampling and excavations in the TSF3 area.
Geological interpretation	 Confidence in (or conversely, the uncertainty of) the geological interpretation of the mineral deposit. Nature of the data used and of any assumptions made. The effect, if any, of alternative interpretations on Mineral Resource estimation. The use of geology in guiding and controlling Mineral Resource estimation. The factors affecting continuity both of grade and geology. 	 Confidence in the geological interpretation is considered to be moderately high, outcrop is exposed in open pit floors and walls and drilling data at a spacing of 25x25m, which provides sufficient information to define the mineralised pegmatite lenses. The structural controls on the pegmatites are relatively complex resulting in folded and faulted outcomes, which prevent a high level of certainty. This is most apparent to the west where vertical pegmatites are interpreted, without appropriately orientated drilling. Uncertainty related to the identification of the mineralisation has been simplified by the assumption that all mineralisation is contained within pegmatite – a readily identified rock contrasting strongly with the surrounding host rocks. The logged, interpreted and wireframe geology has been assumed to be the mineralisation boundary.
Dimensions	The extent and variability of the Mineral Resource expressed as length (along strike or otherwise), plan width, and depth below surface to the upper and lower limits of the Mineral Resource.	 A total of 40 separate pegmatite lenses have been interpreted. Individually they extend over strike lengths of between 100m and 1000m; with a project strike extending over 1.4km. Cross strike extents range from 50 to 300m for individual lenses, with vertical thicknesses of the lenses ranging from 5 to 50m. The pegmatite lenses have been interpreted to a maximum depth of 300m below the surface. The Li₂O area of the resource consists of two main areas of the Cassiterite deposit, respectively 200m x 300m and 100m x 200m.
Estimation and modelling techniques	 The nature and appropriateness of the estimation technique(s) applied and key assumptions, including treatment of extreme grade values, domaining, interpolation parameters and maximum distance of extrapolation from data points. If a computer assisted estimation method was chosen include a description of computer software and parameters used. The availability of check estimates, previous estimates and/or mine production records and 	 All modelling and estimation has been carried out in Micromine 2016 (SP5) software. A conventional rotated, sub-celled block model framework has been set up. Cell sizes are based on approximately half to one quarter the nominal drill hole spacing. (5m East x 10m North x 2.5m RL). Sub-cells are 1m East, 1m North and 0.5m RL to provide a detailed representation of the pegmatites. Block model grade estimates have been generated using Ordinary Kriging interpolation. Search and sample number parameters have been set up following variography and Kriging



Criteria	JORC Code explanation	Commentary
	 whether the MRE takes appropriate account of such data. The assumptions made regarding recovery of by-products. Estimation of deleterious elements or other non-grade variables of economic significance (eg sulphur for acid mine drainage characterisation). In the case of block model interpolation, the block size in relation to the average sample spacing and the search employed. Any assumptions behind modelling of selective mining units. Any assumptions about correlation between variables. Description of how the geological interpretation was used to control the resource estimates. Discussion of basis for using or not using grade cutting or capping. The process of validation, the checking process used, the comparison of model data to drill hole data, and use of reconciliation data if available. 	 Neighbourhood Analysis. Estimation is carried out in three passes, with a first search of 60m x 60m x 10m, a second search of 120m x 120m x 10m and a final pass of 200m x 200m x 25m. Primary estimation is carried out on Li2O%. Estimation is limited to material coded as pegmatite. Estimation is carried out in unfolded space. A top cut of 4% Li₂O has been used to mitigate the effect of a small number of high grade outliers. Block model validation has been carried out by several methods, including: Drill Hole Plan and Section Review Model versus Data Statistics by Domain Easting, northing and RL swathe plots All validation methods have produced acceptable results.
Moisture	 Whether the tonnages are estimated on a dry basis or with natural moisture, and the method of determination of the moisture content. 	Tonnages are estimated on a dry basis.
Cut-off parameters	The basis of the adopted cut-off grade(s) or quality parameters applied.	Economic analysis is not available as yet, so the resource has been reported at a range of cut-offs.
Mining factors or assumptions	 Assumptions made regarding possible mining methods, minimum mining dimensions and internal (or, if applicable, external) mining dilution. It is always necessary as part of the process of determining reasonable prospects for eventual economic extraction to consider potential mining methods, but the assumptions made regarding mining methods and parameters when estimating Mineral Resources may not always be rigorous. Where this is the case, this should be reported with an explanation of the basis of the mining assumptions made. 	 Mining is assumed to be by conventional open pit. No mining factors have been applied to the resource model. As the pegmatite lenses interpolated for Li₂O have relatively limited vertical extent (generally less than 200m below the current topography) no lower limit has been placed on the likelihood of extraction.
Metallurgical factors or assumptions	• The basis for assumptions or predictions regarding metallurgical amenability. It is always necessary as part of the process of determining reasonable prospects for eventual economic extraction to consider potential metallurgical methods, but the assumptions regarding metallurgical treatment processes and parameters made when reporting Mineral Resources may not always be rigorous. Where this is the case, this should be reported with an explanation of the basis of the metallurgical assumptions made.	No assumptions applied
Environmental factors or	 Assumptions made regarding possible waste and process residue disposal options. It is always necessary as part of the process of 	 The Wodgina Project is an active mining area and has a history of mining. No environmental assumptions have been



Criteria	JORC Code explanation	Commentary
assumptions	determining reasonable prospects for eventual economic extraction to consider the potential environmental impacts of the mining and processing operation. While at this stage the determination of potential environmental impacts, particularly for a greenfields project, may not always be well advanced, the status of early consideration of these potential environmental impacts should be reported. Where these aspects have not been considered this should be reported with an explanation of the environmental assumptions made.	made or considered as part of this estimate.
Bulk density	 Whether assumed or determined. If assumed, the basis for the assumptions. If determined, the method used, whether wet or dry, the frequency of the measurements, the nature, size and representativeness of the samples. The bulk density for bulk material must have been measured by methods that adequately account for void spaces (vugs, porosity, etc.), moisture and differences between rock and alteration zones within the deposit. Discuss assumptions for bulk density estimates used in the evaluation process of the different materials. 	 Dry Bulk density of the rock types within the estimated area has been assigned based on the division of rock type and weathering condition. The source data was the conclusions of the May 2006 Study by Arthur and MacDonald. In this study specific gravity determinations were obtained for over 200 different samples. These results were compared to core bulk density measurements and values used historically. The conclusion derived a table of recommended bulk density values to be used in future resource modelling work. One exception was made whereby the recommended value for transitional metasediments was lowered from 2.98 to 2.8gm/cm3. A value of 1.8gm/cm3 has been assigned to unconsolidated fill within the pits. The assigned values adequately account for the different primary rock types and weathering state of those rocks.
Classification	 The basis for the classification of the Mineral Resources into varying confidence categories. Whether appropriate account has been taken of all relevant factors (ie relative confidence in tonnage/grade estimations, reliability of input data, confidence in continuity of geology and metal values, quality, quantity and distribution of the data). Whether the result appropriately reflects the Competent Person's view of the deposit. 	 The mineral resource has been classified in the indicated and inferred categories, in accordance with the 2012 Australasian Code for Reporting of Mineral Resources and Ore Reserves (JORC Code). A range of criteria has been considered in determining this classification including: Geological and grade continuity Data quality. Drill hole spacing. Modelling technique and kriging output parameters. The Competent Person is in agreement with this classification of the resource.
Audits or reviews	The results of any audits or reviews of MREs.	No audits have been carried out.
Discussion of relative accuracy/ confidence	 Where appropriate a statement of the relative accuracy and confidence level in the MRE using an approach or procedure deemed appropriate by the Competent Person. For example, the application of statistical or geostatistical procedures to quantify the relative accuracy of the resource within stated confidence limits, or, if such an approach is not deemed appropriate, a qualitative discussion of the factors that could affect the relative accuracy and confidence of the estimate. 	 The risk assessment review which has been carried out on the Wodgina Pegmatites Li₂O Resource Estimate is qualitative in nature and based on the general approach used by resource estimation practitioners and consultants to indicate in relative terms the level of risk or uncertainty that may exist with respect to resource estimation which have cumulative effects on project outcomes. Relative levels of risk have been assessed as generally low occasionally tending towards moderate with respect to certain aspects of the estimation.



Criteria	JORC Code explanation	Commentary
	 The statement should specify whether it relates to global or local estimates, and, if local, state the relevant tonnages, which should be relevant to technical and economic evaluation. Documentation should include assumptions made and the procedures used. These statements of relative accuracy and confidence of the estimate should be compared with production data, where available. 	