

# **VISUAL COPPER MINERALISATION AT RED BORE**

#### Highlights:

- > Copper mineralisation observed in Red Bore drill core
  - Supergene malachite (copper carbonate) recorded
  - Mineralisation observed in weathered shear zone near surface




Figure 1. Malachite observed at 14m down hole. Interval shown is approximately 45cm long

Note: The presence of copper mineralisation of this style at this depth is entirely consistent with the mineralisation known to exist at this prospect. These are preliminary observations. Grade and thickness will not be established until the core is cut, sampled and assayed. At this stage of the drilling program it remains uncertain as to whether this mineralisation will continue at depth.

Thundelarra has begun diamond drilling at its 90%-owned Red Bore prospect (M52/597) in Western Australia's Doolgunna region. The first hole is designed to test a concept that the mineralisation delineated in earlier drill programs in 2010 and 2011, and which provided the basis for the 2004 JORC Code indicated mineral resource announced to the market on 04 May 2012, may lie in a pencil-like shoot that is controlled by local structural features.

This initial intercept of malachite (copper carbonate) mineralisation in the oxide zone establishes the presence of copper mineralisation but the full extent cannot yet be confirmed.

Previous holes were drilled almost entirely towards the north (360° azimuth) at 60° declination. The concept currently being tested requires one or more holes to be drilled towards 222° (roughly south-west) and at a declination of 70° or steeper. The objective is to intersect the mineralisation and if it is shown to be a plunging cigar- or pencil- like shoot then the drillhole will be closely monitored and controlled so that the true extent and geometry of the body of that mineralisation can be established. By coring from surface the drill program will collect important geological data about the orientation of the rocks and the structures (shearing and folding) that may have a bearing on the location of current and future mineralisation targets.

+61 8 9389 6927

Fax: +61 8 9389 5593

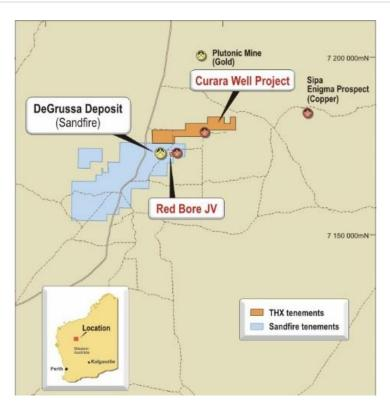


Figure 2. Location map of Red Bore and Curara Well Projects showing proximity to DeGrussa copper-gold mine (Sandfire Resources NL). Scale: grid spacing is 30 km.

The first hole of the program has revealed an interval of 5m from 13.17m to 17.24m downhole that is in a shear zone containing malachite and chalcocite copper minerals together with haematite and magnetite iron minerals.

Below the shear zone the hole encountered a series of basaltic / doleritic rocks with occasional tuffs within fault zones. This indicates that the hole was collared slightly too far to the south-west. The rig has been relocated and a second hole, collared approximately 10m to the north-east, will be inclined at 80° to intercept the interpreted position of the mineralisation beneath the shear zone.

This program will comprise a number of diamond drillholes (at least two) for a total advance of approximately of 1,000m (Table 1).

Hole	East	North	RL	Depth	Dip	Azimuth	Prospect	Licence
TRBDD01	735920	7172551	577m	45m	-70°	222°	Red Bore	M52/597
TRBDD02	735931	7172562	577m	tba	-80°	220°	Red Bore	M52/597
TRBDD03	412554	8071782	tba	tba	-70°	010°	Red Bore	M52/597

Table 1. Details of the holes to be drilled. All locations on Australian Geodetic Grid MGA94-52.




Figure 3. Copper mineralisation in shear zone at 14.7m down hole.

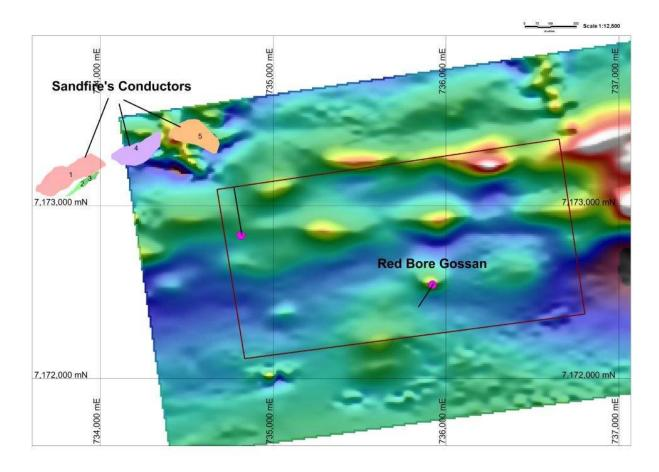


Figure 4: Drill collar location and intended drill azimuth shown on TMI image. Grid spacing is 1,000m. Notional surface traces of the DeGrussa deposits overlain to provide geographical context.

For Further Information Contact:
Mr Tony Lofthouse - Chief Executive Officer
+61 8 9389 6927

THUNDELARRA LIMITED Issued Shares: 275.5M ASX Codes: THX

#### Competent Person Statement

The details contained in this report that pertain to Exploration Results, Mineral Resources or Ore Reserves, are based upon, and fairly represent, information and supporting documentation compiled by Mr Costica Vieru, a Member of the Australian Institute of Geoscientists and a full-time employee of the Company. Mr Vieru has sufficient experience which is relevant to the style(s) of mineralisation and type(s) of deposit under consideration and to the activity which he is undertaking to qualify as a Competent Person as defined in the 2012 edition of the "Australasian Code for Reporting of Exploration Results, Mineral Resources and Ore Reserves" (JORC Code). Mr Vieru consents to the inclusion in this report of the matters based upon the information in the form and context in which it appears.

# Appendix 1: JORC Table 1 Checklist of Assessment and Reporting Criteria

# **Section 1 Sampling Techniques and Data**

(Criteria in this section apply to all succeeding sections.)

Criteria	JORC Code Explanation	Commentary
Sampling	Nature and quality of sampling (eg cut channels, random	This is a diamond drilling program. The holes are being
techniques	chips, or specific specialised industry standard measurement	drilled with HQ core from surface. To date no samples have
	tools appropriate to the minerals under investigation, such as	been taken as the core will need to be logged and cut first.
	down-hole gamma sondes, or handheld XRF instruments, etc).	The core is examined visually and logged by the geologist.
	These examples should not be taken as limiting the broad	Any evidence of alteration or the presence of mineralisation is
	meaning of sampling.	tested by hand-held XRF for metal content.
	Include reference to measures taken to ensure sample	No samples have been taken yet due to the early stage of
ļ	representivity and the appropriate calibration of any	the program. The core will be cut and sampled upon
	measurement tools or systems used.	completion of the program.
	Aspects of the determination of mineralisation that are	The presence or absence of mineralisation is initially
	material to the Public Report. In cases where 'industry	determined visually by the site geologist, based on experience
	standard' work has been done this would be relatively simple	and expertise in evaluating the styles of mineralisation being
	(eg 'reverse circulation drilling was used to obtain 1m samples	sought. Hand-held XRF testing is conducted to provide
	from which 3 kg was pulverised to produce a 30g charge for	additional technical data to support or refute interpretations
	fire assay'). In other cases more explanation may be required,	of the visual observations. The Delta XRF Analyser is
	such as where there is coarse gold that has inherent sampling	calibrated before each session and is serviced according to the
	problems. Unusual commodities or mineralisation types (eg	manufacturer's (Olympus) recommended schedule. XRF data
	submarine nodules) may warrant disclosure of detailed	is not considered sufficiently rigorous to warrant public
	information.	reporting.
Drilling	Drill type (eg core, reverse circulation, open-hole hammer,	This hole is a diamond drillhole being drilled at HQ size
techniques	rotary air blast, auger, Bangka, sonic, etc) and details (eg core	(63.5mm diameter) on a truck-mounted rig with booster and
	diameter, triple or standard tube, depth of diamond tails,	auxiliary using triple tube coring to maximise core recovery.
	face-sampling bit or other type, whether core is oriented and if so, by what method, etc).	
Drill sample	Method of recording and assessing core and chip sample	To date the recording of the recovered core is by visual
recovery	recoveries and results assessed.	inspection. Sampling will follow upon completion of the
,		program. Core recovery is good (in the order of 80% at
		present) given that the near surface intervals include zones of
		weathering, heavy shearing, and clay alteration.
	Measures taken to maximise sample recovery and ensure representative nature of the samples.	Triple tube coring is being used to maximise core recovery.
	Whether a relationship exists between sample recovery	No samples have yet been submitted for assay so no
	and grade and whether sample bias may have occurred due to	information is yet available to comment on any relationship
	preferential loss/gain of fine/coarse material.	
	processing to the processing t	between sample recovery and grade.
Logging	Whether core and chip samples have been geologically and	
Logging		between sample recovery and grade.
Logging	Whether core and chip samples have been geologically and	between sample recovery and grade.     Core is being logged visually by experienced and competent
Logging	Whether core and chip samples have been geologically and geotechnically logged to a level of detail to support appropriate Mineral Resource estimation, mining studies and metallurgical studies.	between sample recovery and grade.     Core is being logged visually by experienced and competent
Logging	Whether core and chip samples have been geologically and geotechnically logged to a level of detail to support appropriate Mineral Resource estimation, mining studies and	between sample recovery and grade.     Core is being logged visually by experienced and competent
Logging	<ul> <li>Whether core and chip samples have been geologically and geotechnically logged to a level of detail to support appropriate Mineral Resource estimation, mining studies and metallurgical studies.</li> <li>Whether logging is qualitative or quantitative in nature.</li> <li>Core (or costean, channel, etc) photography.</li> </ul>	Core is being logged visually by experienced and competent geologists.
Logging	<ul> <li>Whether core and chip samples have been geologically and geotechnically logged to a level of detail to support appropriate Mineral Resource estimation, mining studies and metallurgical studies.</li> <li>Whether logging is qualitative or quantitative in nature.</li> </ul>	between sample recovery and grade.     Core is being logged visually by experienced and competent geologists.      Each interval of core is being photographed and recorded.
Logging	<ul> <li>Whether core and chip samples have been geologically and geotechnically logged to a level of detail to support appropriate Mineral Resource estimation, mining studies and metallurgical studies.</li> <li>Whether logging is qualitative or quantitative in nature.</li> <li>Core (or costean, channel, etc) photography.</li> </ul>	between sample recovery and grade.     Core is being logged visually by experienced and competent geologists.      Each interval of core is being photographed and recorded prior to eventual sampling and assay.
	<ul> <li>Whether core and chip samples have been geologically and geotechnically logged to a level of detail to support appropriate Mineral Resource estimation, mining studies and metallurgical studies.</li> <li>Whether logging is qualitative or quantitative in nature.</li> <li>Core (or costean, channel, etc) photography.</li> <li>The total length and percentage of the relevant</li> </ul>	between sample recovery and grade.     Core is being logged visually by experienced and competent geologists.      Each interval of core is being photographed and recorded prior to eventual sampling and assay.
Sub-sampling techniques	Whether core and chip samples have been geologically and geotechnically logged to a level of detail to support appropriate Mineral Resource estimation, mining studies and metallurgical studies.      Whether logging is qualitative or quantitative in nature. Core (or costean, channel, etc) photography.      The total length and percentage of the relevant intersections logged.      If core, whether cut or sawn and whether quarter, half or all core taken.	Core is being logged visually by experienced and competent geologists.      Each interval of core is being photographed and recorded prior to eventual sampling and assay.      The entire length of each drillhole is logged and evaluated.      No sampling of the core has been carried out yet.
Sub-sampling techniques	Whether core and chip samples have been geologically and geotechnically logged to a level of detail to support appropriate Mineral Resource estimation, mining studies and metallurgical studies.     Whether logging is qualitative or quantitative in nature. Core (or costean, channel, etc) photography.     The total length and percentage of the relevant intersections logged.     If core, whether cut or sawn and whether quarter, half or all core taken.     If non-core, whether riffled, tube sampled, rotary split, etc	Core is being logged visually by experienced and competent geologists.      Each interval of core is being photographed and recorded prior to eventual sampling and assay.      The entire length of each drillhole is logged and evaluated.
Sub-sampling techniques and sample	Whether core and chip samples have been geologically and geotechnically logged to a level of detail to support appropriate Mineral Resource estimation, mining studies and metallurgical studies.      Whether logging is qualitative or quantitative in nature. Core (or costean, channel, etc) photography.      The total length and percentage of the relevant intersections logged.      If core, whether cut or sawn and whether quarter, half or all core taken.      If non-core, whether riffled, tube sampled, rotary split, etc and whether sampled wet or dry.	between sample recovery and grade.     Core is being logged visually by experienced and competen geologists.      Each interval of core is being photographed and recorded prior to eventual sampling and assay.     The entire length of each drillhole is logged and evaluated.      No sampling of the core has been carried out yet.      Not relevant as the program is coring.
Sub-sampling techniques	Whether core and chip samples have been geologically and geotechnically logged to a level of detail to support appropriate Mineral Resource estimation, mining studies and metallurgical studies.      Whether logging is qualitative or quantitative in nature. Core (or costean, channel, etc) photography.      The total length and percentage of the relevant intersections logged.      If core, whether cut or sawn and whether quarter, half or all core taken.      If non-core, whether riffled, tube sampled, rotary split, etc and whether sampled wet or dry.      For all sample types, the nature, quality and	Core is being logged visually by experienced and competen geologists.      Each interval of core is being photographed and recorded prior to eventual sampling and assay.      The entire length of each drillhole is logged and evaluated.      No sampling of the core has been carried out yet.
Sub-sampling techniques and sample	Whether core and chip samples have been geologically and geotechnically logged to a level of detail to support appropriate Mineral Resource estimation, mining studies and metallurgical studies.      Whether logging is qualitative or quantitative in nature. Core (or costean, channel, etc) photography.      The total length and percentage of the relevant intersections logged.      If core, whether cut or sawn and whether quarter, half or all core taken.      If non-core, whether riffled, tube sampled, rotary split, etc and whether sampled wet or dry.      For all sample types, the nature, quality and appropriateness of the sample preparation technique.	between sample recovery and grade.     Core is being logged visually by experienced and competen geologists.      Each interval of core is being photographed and recorded prior to eventual sampling and assay.     The entire length of each drillhole is logged and evaluated.      No sampling of the core has been carried out yet.      Not relevant as the program is coring.      Not relevant as the core has not yet been sampled.
Sub-sampling techniques and sample	Whether core and chip samples have been geologically and geotechnically logged to a level of detail to support appropriate Mineral Resource estimation, mining studies and metallurgical studies.      Whether logging is qualitative or quantitative in nature. Core (or costean, channel, etc) photography.      The total length and percentage of the relevant intersections logged.      If core, whether cut or sawn and whether quarter, half or all core taken.      If non-core, whether riffled, tube sampled, rotary split, etc and whether sampled wet or dry.      For all sample types, the nature, quality and appropriateness of the sample preparation technique.      Quality control procedures adopted for all sub-sampling	between sample recovery and grade.     Core is being logged visually by experienced and competen geologists.      Each interval of core is being photographed and recorded prior to eventual sampling and assay.     The entire length of each drillhole is logged and evaluated.      No sampling of the core has been carried out yet.      Not relevant as the program is coring.
Sub-sampling techniques and sample	Whether core and chip samples have been geologically and geotechnically logged to a level of detail to support appropriate Mineral Resource estimation, mining studies and metallurgical studies.      Whether logging is qualitative or quantitative in nature. Core (or costean, channel, etc) photography.      The total length and percentage of the relevant intersections logged.      If core, whether cut or sawn and whether quarter, half or all core taken.      If non-core, whether riffled, tube sampled, rotary split, etc and whether sampled wet or dry.      For all sample types, the nature, quality and appropriateness of the sample preparation technique.      Quality control procedures adopted for all sub-sampling stages to maximise representivity of samples.	<ul> <li>between sample recovery and grade.</li> <li>Core is being logged visually by experienced and competen geologists.</li> <li>Each interval of core is being photographed and recorded prior to eventual sampling and assay.</li> <li>The entire length of each drillhole is logged and evaluated.</li> <li>No sampling of the core has been carried out yet.</li> <li>Not relevant as the program is coring.</li> <li>Not relevant as the core has not yet been sampled.</li> <li>Not relevant as the core has not yet been sampled.</li> </ul>
Sub-sampling techniques and sample	Whether core and chip samples have been geologically and geotechnically logged to a level of detail to support appropriate Mineral Resource estimation, mining studies and metallurgical studies.  Whether logging is qualitative or quantitative in nature. Core (or costean, channel, etc) photography.  The total length and percentage of the relevant intersections logged.  If core, whether cut or sawn and whether quarter, half or all core taken.  If non-core, whether riffled, tube sampled, rotary split, etc and whether sampled wet or dry.  For all sample types, the nature, quality and appropriateness of the sample preparation technique.  Quality control procedures adopted for all sub-sampling stages to maximise representivity of samples.  Measures taken to ensure that the sampling is	between sample recovery and grade.     Core is being logged visually by experienced and competen geologists.      Each interval of core is being photographed and recorded prior to eventual sampling and assay.     The entire length of each drillhole is logged and evaluated.      No sampling of the core has been carried out yet.      Not relevant as the program is coring.      Not relevant as the core has not yet been sampled.
Sub-sampling techniques and sample	Whether core and chip samples have been geologically and geotechnically logged to a level of detail to support appropriate Mineral Resource estimation, mining studies and metallurgical studies.  Whether logging is qualitative or quantitative in nature. Core (or costean, channel, etc) photography.  The total length and percentage of the relevant intersections logged.  If core, whether cut or sawn and whether quarter, half or all core taken.  If non-core, whether riffled, tube sampled, rotary split, etc and whether sampled wet or dry.  For all sample types, the nature, quality and appropriateness of the sample preparation technique.  Quality control procedures adopted for all sub-sampling stages to maximise representivity of samples.  Measures taken to ensure that the sampling is representative of the in situ material collected, including for	<ul> <li>between sample recovery and grade.</li> <li>Core is being logged visually by experienced and competen geologists.</li> <li>Each interval of core is being photographed and recorded prior to eventual sampling and assay.</li> <li>The entire length of each drillhole is logged and evaluated.</li> <li>No sampling of the core has been carried out yet.</li> <li>Not relevant as the program is coring.</li> <li>Not relevant as the core has not yet been sampled.</li> <li>Not relevant as the core has not yet been sampled.</li> </ul>
Sub-sampling techniques and sample	Whether core and chip samples have been geologically and geotechnically logged to a level of detail to support appropriate Mineral Resource estimation, mining studies and metallurgical studies.  Whether logging is qualitative or quantitative in nature. Core (or costean, channel, etc) photography.  The total length and percentage of the relevant intersections logged.  If core, whether cut or sawn and whether quarter, half or all core taken.  If non-core, whether riffled, tube sampled, rotary split, etc and whether sampled wet or dry.  For all sample types, the nature, quality and appropriateness of the sample preparation technique.  Quality control procedures adopted for all sub-sampling stages to maximise representivity of samples.  Measures taken to ensure that the sampling is	<ul> <li>between sample recovery and grade.</li> <li>Core is being logged visually by experienced and competen geologists.</li> <li>Each interval of core is being photographed and recorded prior to eventual sampling and assay.</li> <li>The entire length of each drillhole is logged and evaluated.</li> <li>No sampling of the core has been carried out yet.</li> <li>Not relevant as the program is coring.</li> <li>Not relevant as the core has not yet been sampled.</li> <li>Not relevant as the core has not yet been sampled.</li> </ul>

• 11:		
Quality of	The nature, quality and appropriateness of the assaying	Not relevant as the core has not yet been sampled.
assay data	and laboratory procedures used and whether the technique is	
and	considered partial or total.	
laboratory	For geophysical tools, spectrometers, handheld XRF	The handheld XRF equipment used is an Olympus Delta XRF
tests	instruments, etc, the parameters used in determining the	Analyser Thundelarra follows the manufacturer's
	analysis including instrument make and model, reading times,	recommended calibration protocols and usage practices but
	calibrations factors applied and their derivation, etc.	does not consider XRF readings sufficiently robust for public
		reporting. Thundelarra uses the handheld XRF data as an
		indicator to support both the interpretation of the geological
		logging based on visual observations and the selection of
	a Nature of quality control procedures adopted (or	intervals for submission to laboratories for formal assay.  Not relevant as the core has not yet been sampled.
	Nature of quality control procedures adopted (eg standards, blanks, duplicates, external laboratory checks) and	Not relevant as the core has not yet been sampled.
	whether acceptable levels of accuracy (ie lack of bias) and	
	precision have been established.	
Verification	The verification of significant intersections by either	Not relevant as the core has not yet been sampled.
of sampling	independent or alternative company personnel.	, , , , , , , , , , , , , , , , , , , ,
and assaying	The use of twinned holes.	The program included no twin holes. Holes are being
		drilled in the area of known mineralisation but in a different
		direction to those holes that formed the basis of the reported
		indicated mineral resource (ASX Ann: 04 May 2012). The
		different direction of these holes is deliberate in order to test
		a different interpretation of the geometry and geological
		controls on the known mineralisation. As such, they do not
		constitute twinned holes.
	Documentation of primary data, data entry procedures,	Data is collected and recorded initially on hand-written
	data verification, data storage (physical and electronic)	logs with summary data subsequently transcribed in the field
	protocols.	to electronic files that are then copied to head office.
Location of	Discuss any adjustment to assay data.	Not relevant as the core has not yet been sampled.
Location of	Accuracy and quality of surveys used to locate drill holes     (allowed down hale surveys) treaches mine worthings and	Collar locations were located and recorded using hand-held     COS (Course CAS model) with a twicel course of 15 m.
data points	(collar and down-hole surveys), trenches, mine workings and other locations used in Mineral Resource estimation.	GPS (Garmin 62S model) with a typical accuracy of ±5m.  Down-hole surveys will be carried out on holes exceeding 50m
	other locations used in willeral Resource estimation.	length to ensure that the hole is being directed as targeted.
	Specification of the grid system used.	The map projection applicable to the area is Australian
	- Specification of the grid system used:	Geodetic MGA94, Zone 52.
	Quality and adequacy of topographic control.	Topographic control is based on standard industry practice
	de de la constant de	of using the GPS readings. Local topography is relatively flat.
		Detailed altimetry is not warranted.
Data spacing	Data spacing for reporting of Exploration Results.	Drill hole collars were located and oriented so as to deliver
and		maximum relevant geological information to allow the
distribution		geological model being tested to be assessed effectively.
	Whether the data spacing and distribution is sufficient to	These drillholes are part of a follow-up program to improve
	establish the degree of geological and grade continuity	the understanding of the geometry and geological controls on
	appropriate for the Mineral Resource and Ore Reserve	the known mineralisation and also to test the structures and
	estimation procedure(s) and classifications applied.	establish the geology in the north-western part of the
		tenement to help identify the potential for possible
		repetitions of or extensions to the DeGrussa mineralisation
		(particularly the Conductor 5 deposit) located several hundred metres to the north-west.
	Whether sample compositing has been applied.	Not relevant as the core has not yet been sampled.
Orientation	Whether the orientation of sampling achieves unbiased	Not relevant as the core has not yet been sampled.     Not relevant as the core has not yet been sampled.
of data in	sampling of possible structures and the extent to which this is	The Following as the core has not yet been sampled.
relation to	known, considering the deposit type.	
geological	If the relationship between the drilling orientation and the	Not relevant as the core has not yet been sampled. One of
structure	orientation of key mineralised structures is considered to have	the main objectives of this drilling program is to obtain
	introduced a sampling bias, this should be assessed and	relevant geological information that allows this issue to be
	reported if material.	evaluated.
Sample	The measures taken to ensure sample security.	Samples are collected, transported and stored by Company
security		personnel. They will be delivered to secure locked storage for
		core cutting prior to sampling and submission of appropriate
		sample intervals to the laboratory for assay.
		·
Audits or	The results of any audits or reviews of sampling techniques	Internal reviews are carried out regularly as a matter of
Audits or reviews	The results of any audits or reviews of sampling techniques and data.	

# **Section 2 Reporting of Exploration Results**

(Criteria listed in the preceding section also apply to this section.)

Criteria	JORC Code Explanation	Commentary
Mineral tenement and land tenure status	Type, reference name/number, location and ownership including agreements or material issues with third parties such as joint ventures, partnerships, overriding royalties, native title interests, historical sites, wilderness or national	The Red Bore project comprises one granted mining licence M52/597 of 2 square kilometres in area (2km x 1km). THX holds a 90% interest in the lease and manages the JV with 10% (free carried to decision to mine) partner Mr Bill Richmond.
Status	park and environmental settings.  • The security of the tenure held at the time of reporting	The project is located in the Doolgunna pastoral lease in the Doolgunna region of the Murchison of WA.  The licence is in good standing and there are no known
	along with any known impediments to obtaining a licence to operate in the area.	impediments to obtaining a licence to operate.
Exploration done by other parties	Acknowledgment and appraisal of exploration by other parties.	Regional exploration was carried out in the distant past by Western Mining. Subsequent drilling by Great Australian Resources identified a gold association with the copper mineralisation found by WMC. Mr Richmond pegged the lease over 20 years ago and entered into a JV agreement with THX in April 2010. THX conducted exploration that included mapping, rock chip sampling, geochemical surveys, and geophysical surveys, leading to several drilling campaigns until early 2012. Subsequently THX announced an indicated mineral resource (per the 2004 JORC code) on 04 May 2012 of 48,000t at 3.6% Cu and 0.4gpt Au. No additional work has been carried out on this resource since it was announced to the market.
Geology	Deposit type, geological setting and style of mineralisation.	Exploration carried out by THX included a gravity survey and an induced polarisation survey in 2011 followed up by RC and diamond drilling. A horizon interpreted to be a VMS horizon was identified containing strong copper-gold-silver associations that displays a striking visual and geochemical similarity to the DeGrussa copper-gold deposit currently being mined by Sandfire Resources NL. Some deep IP anomalies remain to be tested and explained.
Drill hole Information	A summary of all information material to the understanding of the exploration results including a tabulation of the following information for all material drill holes:  easting and northing of the drill hole collar elevation or RL (Reduced Level – elevation above sea level in metres) of the drill hole collar dip and azimuth of the hole down hole length and interception depth hole length.	As the drilling program has only just commenced it is premature to attempt to explain or interpret the results to date, beyond stating that the copper mineralisation noted in the oxide zone is consistent with the known geology and provides encouragement for the remainder of the program. This is reinforced in the body of this report. All details of the collar locations and technical parameters of each hole drilled are presented in Appendix 1 and in Table 1 respectively.  All relevant information has been provided in this report.
	that the information is not material and this exclusion does not detract from the understanding of the report, the Competent Person should clearly explain why this is the case.	
Data aggregation methods	<ul> <li>In reporting Exploration Results, weighting averaging techniques, maximum and/or minimum grade truncations (eg cutting of high grades) and cut-off grades are usually material and should be stated.</li> </ul>	Not relevant as the core has not yet been sampled.
	<ul> <li>Where aggregate intercepts incorporate short lengths of high grade results and longer lengths of low grade results, the procedure used for such aggregation should be stated and some typical examples of such aggregations should be shown in detail.</li> </ul>	Not relevant as the core has not yet been sampled.
	The assumptions used for any reporting of metal equivalent values should be clearly stated.	Not relevant as the core has not yet been sampled.

#### THUNDELARRA LIMITED

Relationship between mineralisation widths and intercept lengths	These relationships are particularly important in the reporting of Exploration Results. If the geometry of the mineralisation with respect to the drill hole angle is known, its nature should be reported.  If it is not known and only the down hole lengths are reported, there should be a clear statement to this effect (eg 'down hole length, true width not known').	One objective of this program is to obtain sufficient information to allow the geometry of the mineralisation and its relationship with the structural controls to be established. Insufficient information has been obtained thus far to allow such relationships to be determined.  All intercepts are reported as down hole intercepts and true width is unknown. Where relevant in this report the abbreviations "twu" – for "true width unknown" – is used.
Diagrams	Appropriate maps and sections (with scales) and tabulations of intercepts should be included for any significant discovery being reported. These should include, but not be limited to, a plan view of drill hole collar locations and appropriate sectional views.	Drill collar locations: refer to Table 1. To date, insufficient new drilling has been completed at any of the various targets being tested to support compilation of new sections that would be geologically meaningful and/or instructive.
Balanced reporting	Where comprehensive reporting of all Exploration Results is not practicable, representative reporting of both low and high grades and/or widths should be practiced to avoid misleading reporting of Exploration Results.	This report includes visual observations of copper mineralisation that is relevant to, and has the theoretical potential to be material to, the understanding and interpretation of the extent of the mineralisation at Red Bore. No assays are yet available as the core is yet to be sampled and submitted for assay.
Other substantive exploration data	Other exploration data, if meaningful and material, should be reported including, but not limited to: geological observations; geophysical survey results; geochemical survey results; bulk samples – size and method of treatment; metallurgical test results; bulk density; groundwater, geotechnical and rock characteristics; potential deleterious or contaminating substances.	The exploration results reported herein are visual observations of mineralisation identified in early core recovered from the drilling program. As additional relevant information becomes available it will be reported and announced to provide context to the programs underway.
Further work	The nature and scale of planned further work (eg tests for lateral extensions or depth extensions or large-scale step-out drilling).  Diagrams clearly highlighting the areas of possible	The information obtained from this program will be assessed and will form the basis for planning subsequent programs of work. Such follow-up will take into account the Company's cash balance in the context of types of work that can be funded. Follow-up drilling at Red Bore with the objective of identifying further mineralisation that can eventually contribute to resources is the Company's aim.  Future work programs will be planned when the current
	extensions, including the main geological interpretations and future drilling areas, provided this information is not commercially sensitive.	program is completed. It is premature to present possible extensions as the program is still only at an early stage.

---00000---