

ASX/Media Announcement 27 March 2018

GARDEN GULLY: EXPLORATION UPDATE

Thundelarra is pleased to review progress at our exciting Garden Gully Project near Meekatharra, a well-established and proven gold centre that has produced over seven million ounces to date from a number of mines. Our exploration at Garden Gully began in mid-2016, with the subsequent acquisition of the key Crown Prince prospect where our first drill programme started in late 2017. Work to date has identified new prospects that were previously unknown, of which Lydia is a leading example, and our understanding of the controls on the mineralisation is growing and improving with each work programme.

- Shallow scout drilling started in June 2016 to identify targets
- 11 prospects, many previously unknown, identified for follow-up
- 25,955m drilled in 141 holes prior to current drill programme
 - o 23,432m in 128 reverse circulation (RC) drill holes
 - o 2,523m in 13 diamond drill (DD) holes
- Aircore drilling programme underway at the time of this release to test for near-surface extensions of the mineralised structures
- Now waiting on RC rig to test Crown Prince follow-up targets
- Diamond rig will then drill diamond tails as warranted

The discovery of these new prospects resulted from the initial scout drilling programme. Subsequent testing has delineated structural trends along which the gold-bearing zones are located. The possibility that repetitions of these zones may be present in areas previously untested is the reason for the air core drilling programme currently underway.

The first drilling programme at Crown Prince, carried out in the last calendar quarter of 2017, successfully demonstrated that the known high grade mineralisation (approximately 20 gpt Au) is present at least 130m down plunge below the base of the known mineralisation, thereby clearly demonstrating the potential of the prospect (ASX report 08 February 2018).

Results from over 26,000m drilled in 141 holes (23,556m RC; 2,523m DD) since mid-2016 continue to support the possible existence of a large mineralised system at depth beneath Garden Gully, acting as a single source for the mineralisation identified so far at the various prospects and representing the potential for a major new gold discovery at Garden Gully, located in the Murchison, one of Western Australia's most productive gold provinces.

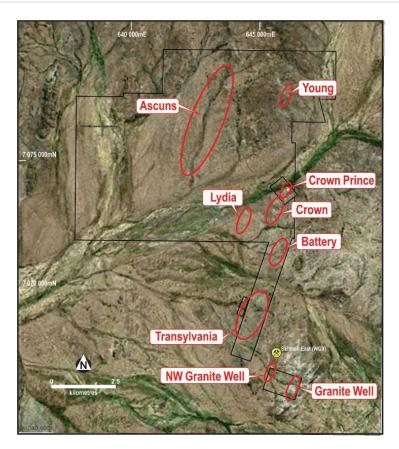


Figure 1. Garden Gully prospects on LandSat image.

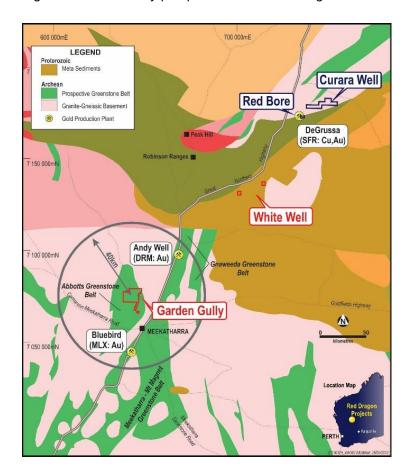


Figure 2. Garden Gully regional location.

The Garden Gully project area is characterised by a veneer of transported cover of variable thickness, underlain in places by a hard subsurface layer of duricrust. We believe that the combination of these factors has contributed to past soil geochemistry surveys failing to identify and locate accurately the underlying primary mineralised structures that our exploration has found. This is the rationale for the programme of air core / narrow diameter hammer drill programmes - to penetrate the transported surface cover and generate more meaningful regolith geochemical profiles that we have shown to generate meaningful targets for follow-up deeper reverse circulation drilling.

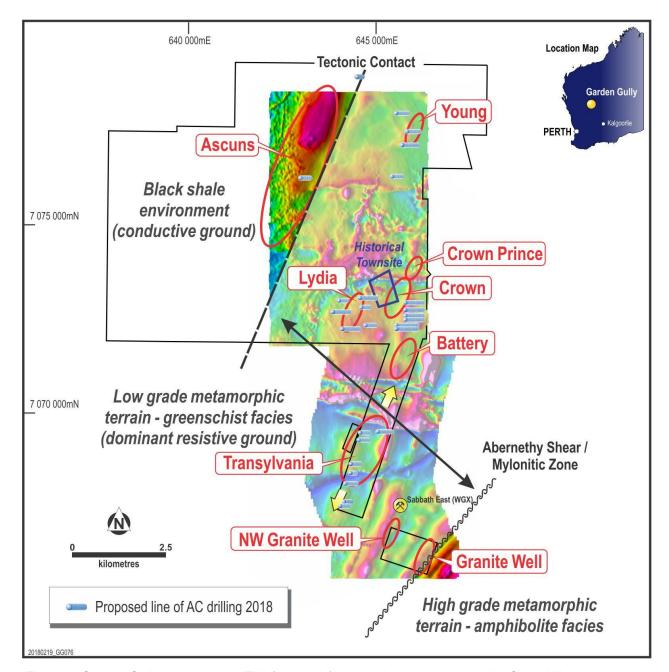


Figure 3. Garden Gully prospects on TMI (magnetic) image showing proposed Air Core drill traverses.

Summary

Our exploration to date at Garden Gully has tested multiple targets and concepts, resulting in previously unidentified zones of mineralisation and improving our understanding of the controls on the mineralisation at Crown Prince, Lydia, Transylvania, Battery and Granite Well prospects. It has

extended known mineralisation and identified new mineralised structures, such as Lydia which remains open at depth and to the north and south. We have confirmed the presence of high grade gold mineralisation at least 130m vertically below the deepest mineralisation previously recorded at Crown Prince and this mineralisation remains open.

The Garden Gully results to date are an unqualified success and continue to demonstrate that the project holds the potential for a significant new body of gold mineralisation in this proven gold province around Meekatharra.

About Garden Gully.

Thundelarra's wholly-owned Garden Gully project comprises 15 granted Prospecting Licences and 2 granted Exploration Licences covering about 78 square kilometres, located in Western Australia's Murchison region about 20 kilometres north-west of the town of Meekatharra.

For Further Information Contact:

Mr Tony Lofthouse - Chief Executive Officer
+61 8 9389 6927

THUNDELARRA LIMITED ASX Code
Quoted Shares: 635.1M THX
Quoted Options: 109.3M THXOB

Competent Person Statement

The details contained in this report that pertain to Exploration Results, Mineral Resources or Ore Reserves, are based upon, and fairly represent, information and supporting documentation compiled by Mr Costica Vieru, a Member of the Australian Institute of Geoscientists and a full-time employee of the Company. Mr Vieru has sufficient experience which is relevant to the style(s) of mineralisation and type(s) of deposit under consideration and to the activity which he is undertaking to qualify as a Competent Person as defined in the 2012 edition of the "Australasian Code for Reporting of Exploration Results, Mineral Resources and Ore Reserves" (JORC Code). Mr Vieru consents to the inclusion in this report of the matters based upon the information in the form and context in which it appears.