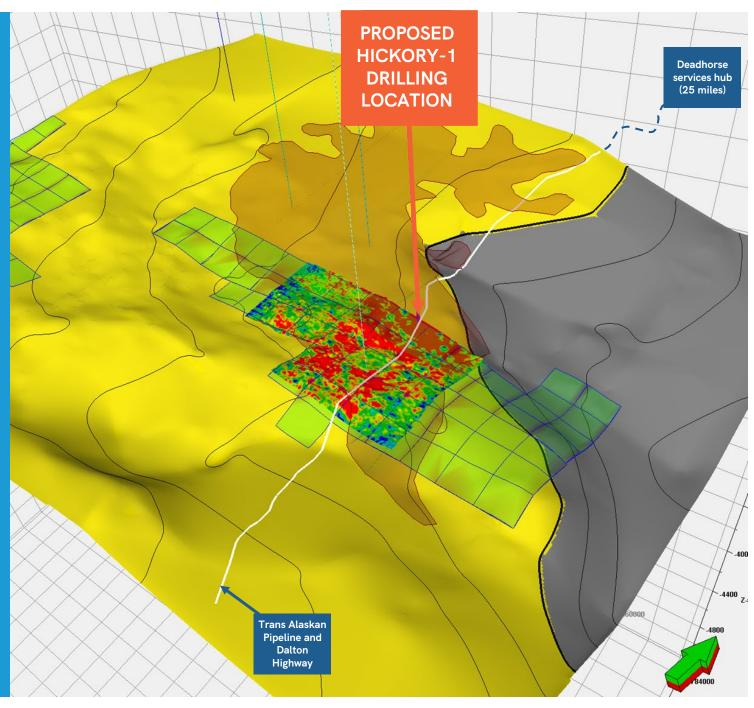


PROJECT PHOENIX

2023 HIGH IMPACT EXPLORATION WELL HICKORY-1

DECEMBER 2022





DISCLAIMER

This presentation ("Presentation") has been prepared 88 Energy Limited (the "Company" or "88 Energy") solely for informational meetings relating to it and is being delivered for information purposes only to a limited number of persons. By attending the meeting where this Presentation is made, or by reading the presentation slides, you agree to be bound by the following limitations.

This Presentation is being supplied to you solely for your information. The Presentation does not purport to contain all information that a prospective investor may require. While the information contained herein has been prepared in good faith neither the Company nor its respective shareholders, directors, officers, agents, employees, or advisors give, has given or has authority to give, any representations or warranties (express or implied) as to, or in relation to, the accuracy, reliability or completeness of the information in this Presentation, or any revision thereof, or of any other written or oral information made or to be made available to any interested party or its advisers (all such information is not to be relied upon for any purpose whatsoever. In furnishing this Presentation, neither the Company or its respective shareholders, directors, officers, agents, employees or advisers undertakes or agree to any obligation to provide the recipient with access to any additional information or to update this Presentation or to correct any inaccuracies in, or omissions from, this Presentation which may become apparent.

This Presentation is confidential and is made available strictly on the basis that it will not be photocopied, reproduced, redistributed or disclosed, in whole or in part, to any other person at any time, nor its contents disclosed or used for any purpose, without the prior written consent of the Company.

The information contained in this Presentation should not be assumed to have been updated at any time subsequent to the date shown on the cover hereof. The distribution of this Presentation does not constitute a representation by any person that such information will be updated at any time after the date of this Presentation.

The information contained herein is intended for information purposes only and is neither an offering document nor for public distribution and are not intended to be, nor should they be construed to be, investment advice or a recommendation by 88 Energy or any of its shareholders, directors, officers, agents, employees or advisors. Each party to whom this Presentation is made available must make its own independent assessment of the Company after making such investigations and taking such advice as may be deemed necessary. In particular, any estimates or projections or opinions contained herein necessarily involve significant elements of subjective judgment, analysis and assumption and each recipient should satisfy itself in relation to such matters. No representation or warranty, express or implied, is made as to the fairness, accuracy, completeness or correctness of the information, opinions and conclusions contained in this Presentation. Any recommendations, forecasts, projections or other forward-looking statements regarding the purchase or sale of 88 Energy's securities may change without notice.

All statements contained herein that are not clearly historical in nature are forward-looking. Forward-looking statements may be identified by use of forward-looking words, such as "expects", "estimates", "plans", "assumes", "anticipates", "opinions", "forecasts", "projections", "guidance", "may", "could", "will", "potential", "intend", "should", "predict" (or the negative thereof) or other statements that are not statements of fact. Similarly, forward-looking statements in this Presentation include, but are not limited to, anticipated developments of 88 Energy's drilling projects and the timing thereof, capital investment levels and the allocation thereof, pipeline capacity, government royalty rates, reserve and resources estimates, the level of expenditures for compliance with environmental regulations, site restoration costs including abandonment and reclamation costs, exploration plans, acquisition and disposition plans including farm out plans, net cash flows, geographic expansion and plans for seismic surveys. Drilling wells is speculative, often involving significant costs that may be more than estimated and may not result in any discoveries. In addition, please note that statements relating to "reserves" or "reserves" or

These statements are only predictions. Actual events or results may differ materially. Although 88 Energy believes the expectations reflected in such forward-looking statements are reasonable, it can give no assurance that such expectations will be realized.

These statements are subject to certain risks and uncertainties and may be based on assumptions that could cause actual results to differ materially from those anticipated or implied in the forward-looking statements. New factors emerge from time to time and 88 Energy cannot assess the potential impact of any such factor on its activities or the extent to which any factors, may cause actual future results to differ materially from those contained in any forward-looking statement.

Statements contained in this Presentation regarding past trends or activities should not be taken as a representation that such trends or activities will continue in the future. These forward-looking statements are made as of the date hereof. Each of 88 Energy and its respective shareholders, directors, officers, agents, employees or advisers disclaim any intent or obligation to update publicly any forward-looking statements, whether as a result of new information, future events or results or otherwise, except as required by law or by any appropriate regulatory authority. Nothing in this Presentation or in documents referred to in it should be considered as a profit forecast and 88 Energy's forward-looking statements are expressly qualified in their entirety by this cautionary statement.

Past performance of the Company or its securities cannot be relied on as a guide to future performance. This Presentation does not constitute, or form part of or contain any invitation or offer to any person to underwrite, subscribe for, otherwise acquire, or dispose of any securities in the Company or advise persons to do so in any jurisdiction, nor shall it, or any part of it, form the basis of or be relied on in connection with or act as an inducement to enter into any contract or commitment therefore. This Presentation does not constitute a recommendation regarding the securities of the Company. No reliance may be placed for any purpose whatsoever on the information or opinions contained in this Presentation or its completeness and no liability whatsoever is accepted for any loss howsoever arising from any use of this Presentation or its contents or otherwise in connection therewith. The Company and its respective directors, officers, employees, agents, representations or advisers shall not be responsible for any costs or expenses incurred by any recipient of this Presentation in connection with the appraisal or investigation of any information contained herein and/ or for any other costs and expenses incurred by such recipient.

The delivery or distribution of this Presentation in or to persons in certain jurisdictions may be restricted by law and persons into whose possession this Presentation comes should inform themselves about, and observe, any such restrictions. Any failure to comply with these restrictions may constitute a violation of the laws of the relevant jurisdiction.

This Presentation is for information purposes only and shall not constitute an offer to buy, sell, issue or acquire, or the solicitation of an offer to buy, sell, issue or acquire, any securities. By attending this Presentation (or by accepting a copy of this Presentation and not immediately returning it), the recipient represents and warrants that it is a person to whom this Presentation may be delivered or distributed without a violation of the laws of any relevant jurisdiction. This Presentation is not to be disclosed to any other person or used for any other purpose and any other person who receives this Presentation should not rely or act upon it.

Pursuant to the requirements of the ASX Listing Rules Chapter 5 and the AIM Rules for Companies, the technical information and resource reporting contained in this Presentation was prepared by, or under the supervision of, Dr Stephen Staley, who is a Non Executive Director of the Company Dr Staley has more than 35 years' experience in the petroleum industry, is a Fellow of the Geological Society of London, and a qualified Geologist Geophysicist who has sufficient experience that is relevant to the style and nature of the oil prospects under consideration and to the activities discussed in this document Dr Staley has reviewed the information and supporting documentation referred to in this Presentation and considers the prospective resource estimates to be fairly represented and consents to its release in the form and context in which it appears His academic qualifications and industry memberships appear on the Company's website and both comply with the criteria for " under clause 3 1 of the Valmin Code 2015 Terminology and standards adopted by the Society of Petroleum Engineers "Petroleum Resources Management System" have been applied in producing this document.

88E confirms that it is not aware of any new information or data that materially affects the information included in the previous market announcement and, in the case of estimates of prospective resources or reserves, that all material assumptions and technical parameters underpinning the estimates in the previous market announcement continue to apply and have not materially changed.

ALASKA - RESOURCES AND RESERVES ESTIMATES & DISCLOSURES

PHOENIX

1. Net entitlement to 88E. Refer to the ASX release dated 23 August 2022 for full details with respect to the Prospective Resource estimate, associated risking and Cautionary Statement below.

PROJECT PHOENIX (FORMERLY REFERRED TO AS ICEWINE EAST) NET ENTITLEMENT PROSPECTIVE RESOURCE (MMBO, UNRISKED)

	Low (1U)	Best (2U)	High (3U)	Mean
Prospects Total	167	621	1,576	647 ¹

ICEWINE WEST

2. Net Entitlement to 88E. Refer to the ASX release dated 10 November 2020 for full details with respect to the Prospective Resource estimate, associated risking and Cautionary Statement below.

PROJECT ICEWINE WEST

NET ENTITLEMENT PROSPECTIVE RESOURCE (MMBO, UNRISKED)

			- / -		
Prospects	Formation	Low (1U)	Best (2U)	High (3U)	Mean
Lima Complex	Seabee	134	613	1756	889
Stellar Fan 1-6	Torok	49	155	452	222

TOTAL MEAN PROSPECTIVE OIL RESOURCE

1,1112

YUKON LEASES

8. Classified in accordance with SPE-PRMS as at 7th November 2018 using probabilistic and deterministic methods on an unrisked basis. Prospects and Leads identified from interpretation of 0 modern 3D seismic acquired in 2018 across the Yukon Leases, which comprises 15,235 gross acres on the Central North Slope of Alaska. 88 Energy is Operator of record at the Yukon Leases (through its wholly owned subsidiary Regenerate Alaska, Inc. Note cautionary statement below.

PROSPECTIVE RESOURCE (MMBO, UNRISKED)

Prospects	Formation	Low	Best	High	Mean
Cascade	Canning / Fan	24	64	162	82
PETM1	Staines Tongue / Topset	3	6	10	6
PETM2	Staines Tongue / Topset	1	1	2	1
TOTAL MEAN P	ROSPECTIVE OIL RESOURCE8				90

UMIAT OIL FIELD

- 3. Refer to ASX Announcement on 11 January 2021 for further detail in relation to pricing assumptions and ASX Reserves & Resources Reporting Notes.
- 4. Note Cautionary Statement below.
- 5. No 1P reserves net estimated currently as there is no plan of development in place that includes all of the necessary approvals required to enter into production.
- 6. This information was prepared and first disclosed under the SPE-PRMS 2007. It has not been updated since to comply with the SPE-PRMS 2018 on the basis that the information has not materially changed since it was last reported.

RESERVES (Barrels of oil; '000) 3,6

RESERVES (Darrets of Oit, 000)		
Classification	Gross	Net ^{3,4}
Proven reserves (1P) ⁵	-	-
Probable reserves (2P)	123,692	94,007
Possible reserves (3P)	57,156	43,439

PROJECT PEREGRINE

7. Please refer to the ASX release dated 16 August 2021 for full details with respect to the Prospective Resource estimate, associated risking and Cautionary Statement below.

PROSPECTIVE RESOURCE (MMBO, UNRISKED)⁷

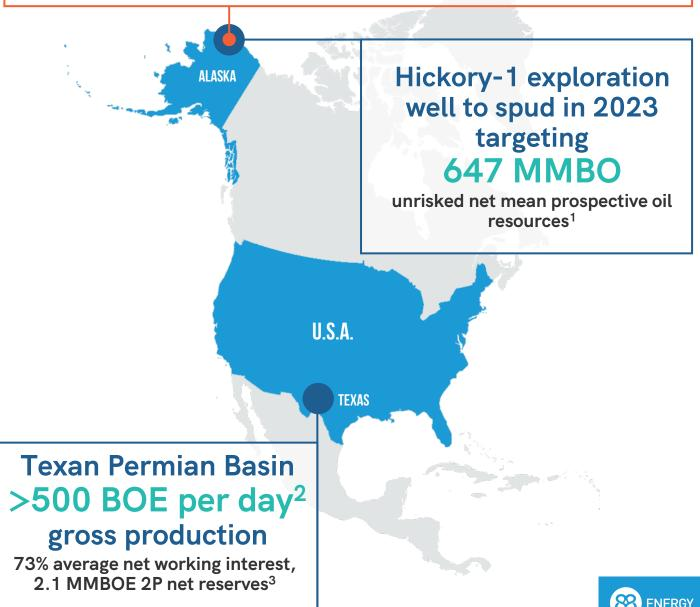
Prospects	Formation	Low	Best	High	Mean
Merlin-2 (N20, N19,N18)	Nanushuk	To be re	assessed w	ith post well	analysis
Merlin-1A (N14S)	Nanushuk	25	87	282	132
Harrier	Nanushuk	41	175	796	353
Harrier Deep	Torok/Basin Floor Fan	35	226	1,132	486

Cautionary Statement: The estimated quantities of petroleum that may be potentially recovered by the application of a future development project relate to undiscovered accumulations. These estimates have both an associated risk of discovery and a risk of development. Further exploration, appraisal and evaluation are required to determine the existence of a significant quantity of potentially movable hydrocarbons.



HIGH IMPACT ALASKAN **EXPLORATION SUPPORTED BY** CONVENTIONAL **TEXAN PRODUCTION ASSETS**

PROJECT PHOENIX: previously the Icewine East acreage



^{1.} Please refer to the ASX release dated 23 August 2022 for full details with respect to the Prospective Resource estimate, associated risking and Cautionary Statement on page 3.

^{2.} Average BOE / day reported by Operator Lonestar I, LLC from 1-15 November 2022 (~70% oil) 3. Please refer to the ASX release dated 21 February 2022 for full details with respect to the initial, reserves estimates and assumptions. Refer also to Cautionary Statement on page 3.

INVESTMENT HIGHLIGHTS

Quality portfolio of Alaskan exploration projects supported by conventional Texan production

EXTENSIVE ALASKAN ACREAGE POSITION



PROJECT PHOENIX:
HIGH IMPACT WELL,
INFRASTRUCTURE-LED
EXPLORATION



INCREASING DIRECT PRODUCTION EXPOSURE



CORPORATE SNAPSHOT

ASX:88E | AIM:88E | OTC:EEENF

CAPITAL STRUCTURE	
Share price ¹	A\$0.010
Shares on issue ²	18,266M
Cash ³	A\$17.5M
Debt ³	NIL
Options and performance rights ²	369M
Market capitalisation (undiluted)	A\$183M

PROJECTS						
Name	Working Interest	Net size (Acre)				
NORTH SLOPE, ALASKA						
Peregrine	100%	~195K				
Phoenix ⁴	~75%	~62K				
Icewine West	~75%	~122K				
Umiat	100%	~18K				
Yukon	100%	~15K				
PERMIAN BASIN	, TEXAS					
Longhorn	~73%	~1k				

^{1.} At 12 December 2022

PLANNED ACTIVITY Q1 2023

- Planning, Permitting and Spud of the Hickory-1 exploration well at Project Phoenix
- Project Leonis acreage final adjudication / lease payment and commencement of work program
- Continued assessment of Alaska portfolio and development of forward work program
- Assessment of new venture opportunities





^{2.} At 23 November 2022

^{3.} Cash position shown reflects 30 September 2022 cash balance (unaudited)

^{4.} Formerly referred to as Icewine East

1. EXTENSIVE ALASKAN ACREAGE POSITION

Premium quality oil exploration assets

Project Phoenix

Operator, ~75% working interest and ~62K net acres

Project Icewine West

Operator, ~75% working interest and ~122K net acres

P Project Peregrine

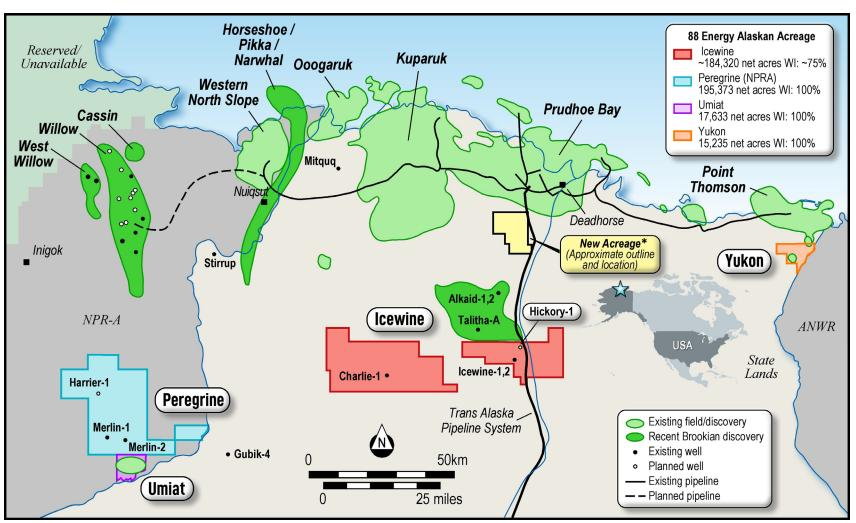
Operator, 100% working interest and ~195K net acres

Umiat Oil Field

Operator, 100% working interest and ~18K net acres

Yukon Leases

Operator, 100% working interest and ~15K net acres



^{*} New Acreage: Project Leonis acreage remains subject to adjudication process, regulatory approvals and formal award which is expected in 1H 2023. Refer to ASX announcement 10 November 2022.



HICKORY-1 WELL SCHEDULED TO SPUD IN 2023 TARGETING 647 MMB0^{1,2}

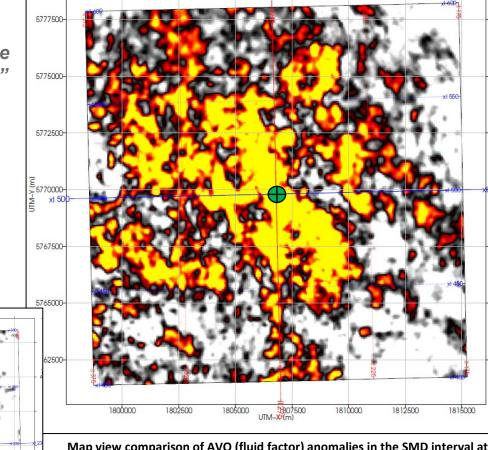
"IMPORTANTLY, THE HICKORY-1 WELL HAS BEEN SIGNIFICANTLY DE-RISKED BY THE RECENT DRILLING AND FLOW TESTS CARRIED OUT ON THE ADJACENT ACREAGE BY PANTHEON RESOURCES, AS WELL AS DATA FROM THE ICEWINE-1 WELL LOGS AND THE MODERN FB3D DATA SET."

- Ashley Gilbert, Managing Director

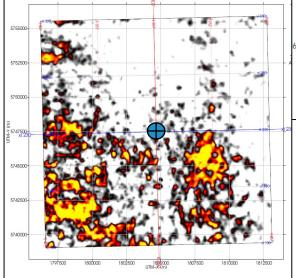
"Hickory-1 well location is selected to test significant fluid factor anomalies in the SMD-C to SMD-A interval."

— Independent geophysical consultants Qeye

Hickory-1 lcewine-1



Map view comparison of AVO (fluid factor) anomalies in the SMD interval at Hickory-1 (above) and Icewine-1 (left)



^{1.} Net mean total unrisked prospective resource. Please refer to the ASX release dated 23 August 2022 for full details with respect to the Prospective Resource estimate, associated risking and the Cautionary Statement on page 3. Hickory-1 is targeting the 647 MMBO unrisked net mean prospective resources for Project Phoenix (formerly known as Icewine East) noted on the Resources and Reserves Estimates on page 3.

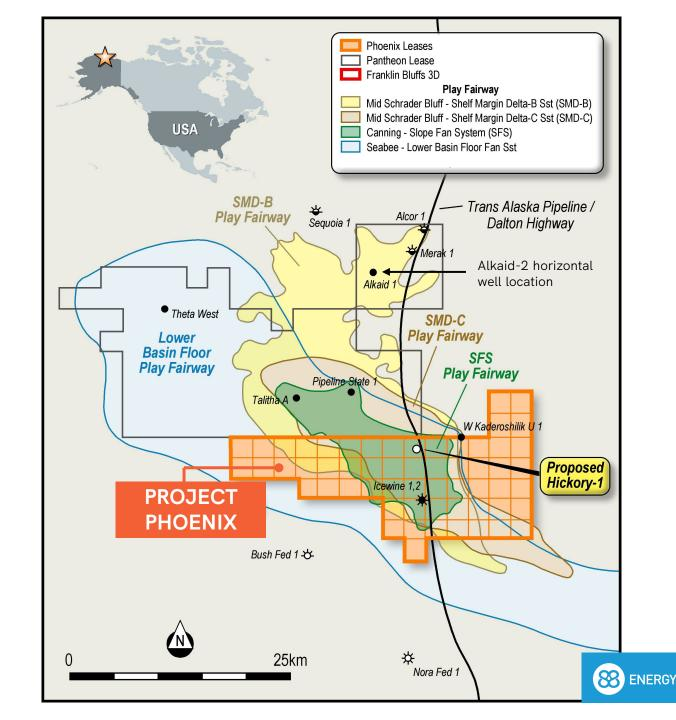
2. Timing of spud in 2023 dependent on pad design and relevant approvals required for desired location. Final well location remains subject to government and Joint Venture approvals.



PROJECT PHOENIX



- A. INFRASTRUCTURE LED EXPLORATION
- B. BENEFITING FROM HISTORIC ON-BLOCK DRILLING AND LOGGING DATA
- C. OFFSET DRILLING RESULTS ASSIST IN LOWERING RISK ASSESSMENT
- D. INFORMED BY AN EXTENSIVE SUITE OF DATA ANALYSIS, INCLUDING 3D SEISMIC
- E. PHASED, SCALABLE DEVELOPMENT APPROACH POSSIBLE
- F. OPTIMAL DRILLING LOCATION FOR PLANNED Q1 2023 HICKORY-1 WELL

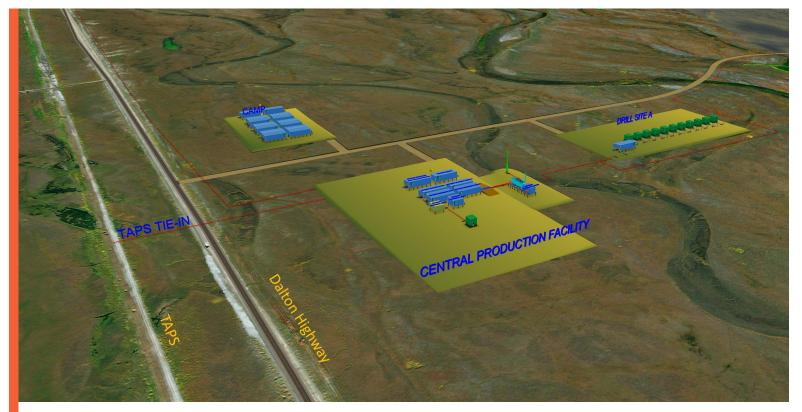


A. INFRASTRUCTURE LED EXPLORATION

For fast-tracked, cost-effective future commercialisation

Hickory-1 is adjacent to the Trans-Alaska Pipeline System (TAPS) and Dalton Highway

- Adjacent to the 414 mile Dalton Highway, running from Deadhorse in the north to the Elliot Highway in the South provides excellent access to services
- Phoenix acreage is also traversed north to south by the Trans-Alaska Pipeline System
- TAPS is one of the worlds largest pipeline systems, consisting of the trans-Alaska crude oil pipeline, 11 pump stations, several hundred miles of feeder pipelines and the Valdez Marine terminal
- Proximity to TAPS provides immediate export infrastructure minimising development CAPEX and time to commercialisation

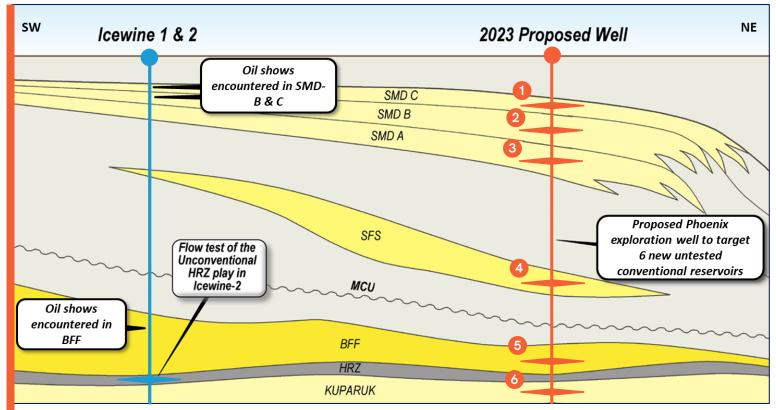


- Conceptual development scenario for an initial Phase 1 development of Project Phoenix
- Location provides opportunity for low-CAPEX future development
- Simple tie-in to TAPS enables opportunity for rapid commercialisation and sale of oil produced

B. BENEFITING FROM HISTORIC ON-BLOCK WELLS AND LOGGING

Re-focus on shallow, proven oil-bearing conventional reservoirs

- Icewine 1 and 2 (88 Energy) were designed and drilled to test a deep unconventional exploration play
- Positive drilling results within the shallower Brookian reservoirs (SMD reservoir play, shown right) were effectively overlooked
- Refreshed exploration strategy will focus on conventional reservoirs that are proven to be oil-bearing within the adjoining acreage to the north, on correlatable sequences with oil shows in Icewine 1
- Trapping mechanism of the Brookian sandstone reservoirs is stratigraphic, with intraformational shales, which formed during marine transgressions
- Hue-HRZ marine shales provide hydrocarbon charge with migration understood to be primarily lateral, along sequence boundaries



- SMD: Oil shows at Icewine 1 and 2 1 2 6
- **SFS:** Primary target for Pantheon at Alkaid. Early Alkaid 2 appraisal and testing data very promising, with oil cuts showing early in flow back process¹ 4
- **BFF:** Oil shows at Icewine 1 **⑤**
- KUPARUK: Upside target and regional producer 60



C. OFFSET DRILLING RESULTS ASSIST IN LOWERING RISK ASSESSMENT

Multi-billion barrels of resource potential within conventional Brookian reservoirs

Alkaid 1 (2015)

- Oil-bearing reservoir encountered in SMD-B and Alkaid Sand (SFS equivalent)
- Alkaid Sand primary zone of interest flow tested at 100 BOPD (35 °API oil)¹
- Test via vertical small "through-tubing single frac" ¹
- Ascribed 76.5 MMbbls of resources in 2020 independent resource assessment ¹

Alkaid 2 (2022)

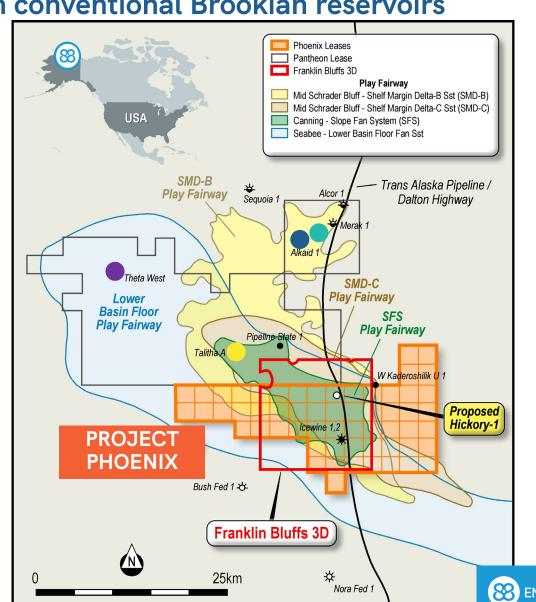
- Oil-bearing reservoir in SMD (272 ft net pay) and Alkaid Sand (155 ft net pay)²
- Deepening of well found further ~200 ft net pay within Alkaid Sand ('Alkaid Deep')²
- Horizontal well section drilled within Alkaid Sand in preparation for long-term test

Talitha A (2021)

- Appraisal well of Pipeline State-1
- Productive zones encountered within SMD, SFS, BFF and KUP³
- Light oil flowed from tests of SFS, BFF & KUP at 45, 73 and "up to 100" BOPD 3
- SMD flow test disrupted by blockage in wellbore, though oil was reported ³

Theta West 1 (2022)

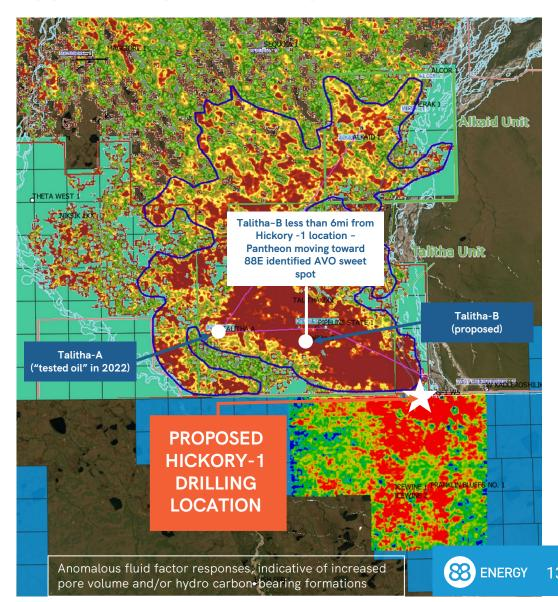
- Upper and Lower BFF units encountered with 1,160 ft gross hydrocarbon bearing reservoir reported ⁴
- Pantheon estimates the BFF resource to be 1.78 Billion barrels recoverable (Contingent Resource) 5
- Flow tested at 57 BOPD from the Lower BFF unit 6
- 1. https://www.pantheonresources.com/about-pantheon/projects/greater-alkaid
- 2. Pantheon Resources public announcement, 29 July 2022
- 3. https://www.pantheonresources.com/about-pantheon/projects/talitha
- 4. Pantheon Resources public announcement, 15 February 2022
- 5. Pantheon Resources public announcement, 25 April 2022
- 6. Pantheon Resources public announcement, 24 March 2022



D. INFORMED BY ANALYSIS OF AN EXTENSIVE DATA SUITE

High quality 2D and 3D seismic data interpretation supported by AVO analysis¹

- Access to an extensive 2D seismic database facilitated initial determination of prospective volumes
- The 225 km² Franklin Bluffs 3D seismic data survey (FB3D) (covering Project Phoenix) was licensed by 88E in 2022
- Seismic studies of the FB3D, including Amplitude Versus Offset (AVO) analysis and seismic inversion were used to optimise the proposed drilling location of Hickory-1
- AVO analysis of FB3D validates 88E's depositional model, with the highest energy region being located within the northeast of the Phoenix acreage immediately adjacent to the shelf break
- Interpretation of the seismic data shows thick reservoir development while RMS amplitude extractions from the SMD reservoir unit indicate the development of higher quality sands at Hickory-1 compared to Icewine-1
- Pantheon's recently proposed Talitha-B well is less than 6
 miles from the planned Hickory-1 location and closer to the
 Phoenix border than prior wells
- This further builds confidence in the Hickory-1 well location given Pantheon's extensive well and seismic data in the area



D. INFORMED BY ANALYSIS OF AN EXTENSIVE DATA SUITE

Shelf Margin Delta (SMD) deposit is the primary target of Hickory-1 drilling

PROJECT PHOENIX UNRISKED NET ENTITLEMENT TO 88E ² PROSPECTIVE OIL RESOURCES (MMSTB) ^{3,4}								
Prospects (Probabilistic)	Best (2U) ⁵	COS ¹	Priority	AVO anomaly	Oil recovery from offset wells	Proximity to tested offset well	Strength of seismic correlation	Facies
Shelf Margin Delta (SMD A, B & C)	140	81%	Primary	Strong	Talitha A	9.3mi	High	Topset
Slope Fan System (SFS)	84	50%	Secondary	Subtle	Alkaid-1 and Talitha A	11.9mi and 9.3mi	Medium	Slope set
Basin Floor Fan (BFF)	341	50%	Secondary	Not detected	Theta West	19.7mi	High	Bottom set
Kuparuk (KUP)	56	72%	Tertiary	Subtle	Talitha A	9.3mi	High	Shallow marine

^{1.} COS represents the geological chance of success as assessed by 88 Energy and reviewed and endorsed by Lee Keeling & Associates, Inc (LKA).

^{4.} The Prospective Resources have not been adjusted for the chance of development. Quantifying the chance of development (COD) requires consideration of both economic and other contingencies, such as legal, regulatory, market access, political, social license, internal and external approvals and commitment to project finance and development timing. As many of these factors are outside the knowledge of LKA they must be used with caution.

5. Refer to slide 24 and the ASX release dated 23 August 2022 for full details with respect to the Prospective Resource estimate, associated risking and the Cautionary Statement on page 3



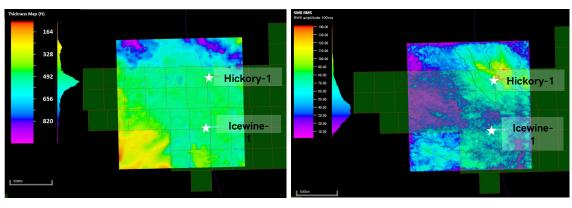
^{2. 88} Energy net resources have been calculated using a 75.227% working interest and a 16.5% royalty.

^{3.} Prospects are subject to a phase risk (oil vs gas). Chance of oil has been assessed as 100% for all targets except for the Kuparuk Formation which has been assessed as 70%. Phase risk not applied to the unrisked numbers.

D. INFORMED BY ANALYSIS OF AN EXTENSIVE DATA SUITE

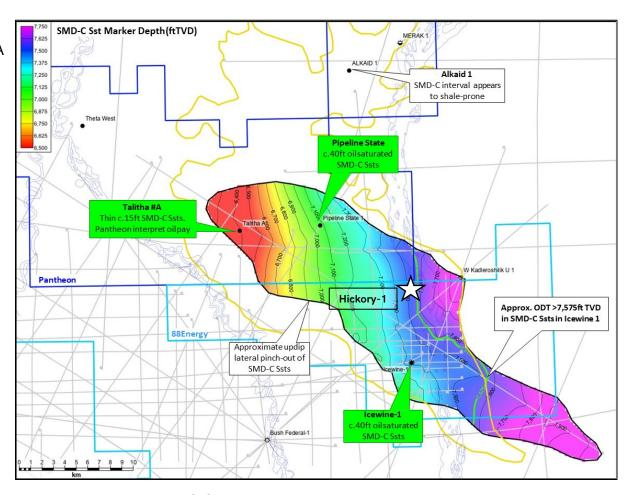
Laterally extensive SMD reservoirs (Mid Schrader Bluff Formation)

- Laterally extensive shelf margin delta deposit consisting of three progradational-aggradational stacked reservoirs: SMD-C,B and A
- Oil-bearing reservoir encountered at Icewine-1 and 2 with petroleum odour and streaming cut noted in mudlog
- Reservoir units dip steadily to the east, with stratigraphic pinchouts up-dip and to the west
- RMS amplitude analysis shows a brightening of the SMD package to the NE, potentially indicating improved reservoir quality, consistent with expectations given the depositional model of a shelf margin



SMD Isopach (ft)

SMD RMS MAP



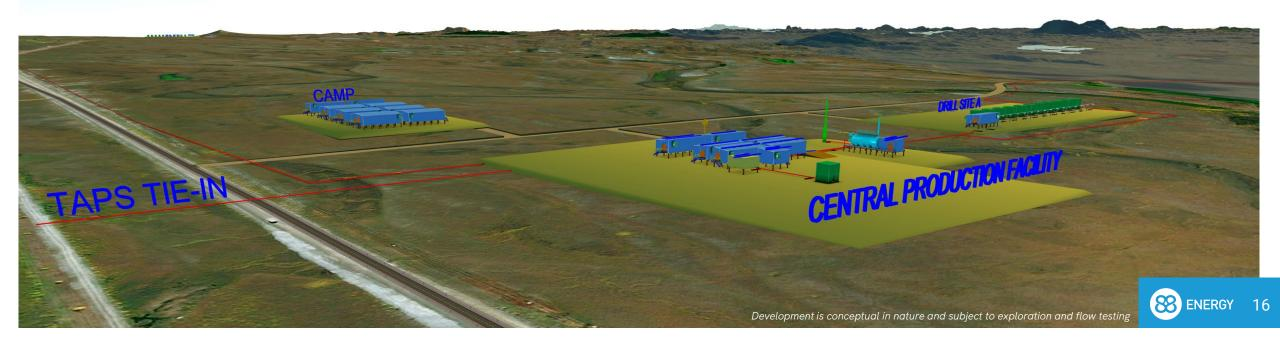
SMD-C Depth Map (ft)

Positive exploration drilling to expedite extended horizontal well test

Phased future development strategy to minimise upfront investment hurdles

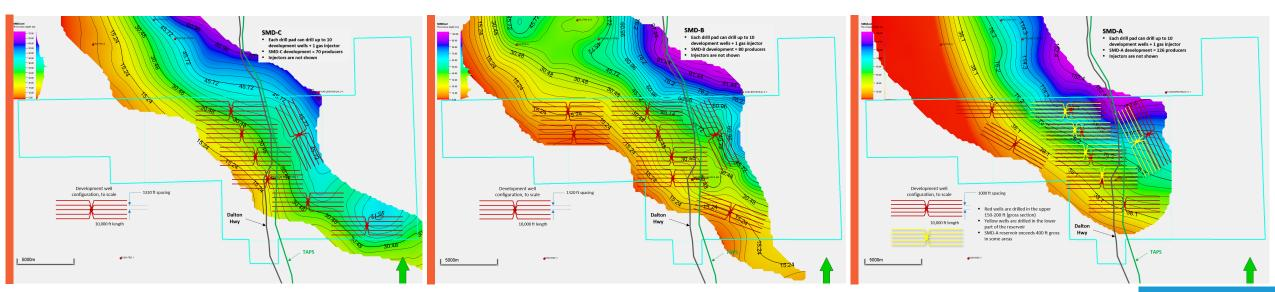
Planned multi-frac long horizontal well development

Scalable model enables greater flexibility in development planning and CAPEX management



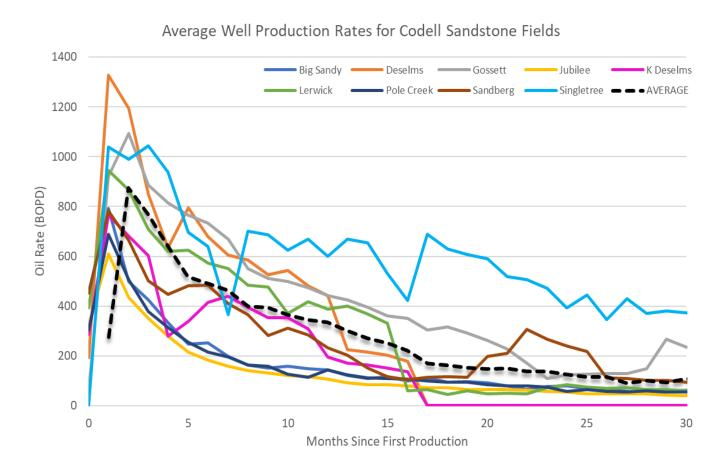
SMD phased development study completed

- A preliminary development study has been commissioned by Accumulate Energy and carried out by NANA Worley in Anchorage
- Multi-phase development considered, with Phase 1 development targeted as a low CAPEX, 10 production well
 'proof of concept' and optimization scenario
 - 10 production wells are all horizontal wells from the single Hickory-1 surface location with short tie-in to TAPS and small footprint
- FID for Phase 2 (and beyond) only approved after 1 year of commercial production from Phase 1
- Study considered modular expandable facilities and tie into TAPS
- Further studies required post Hickory-1 well results



Producing analogue - Codell Sandstone, Northern DJ Basin, Wyoming and Colorado

- A search was conducted to find real world examples of producing fields with similar properties - to calibrate theoretical models
- Many analogs exist, however the Codell has the best data set available at a well level¹
- Provides evidence of commerciality if similar reservoir properties can be demonstrated via testing at Hickory-1
- The Codell Sandstone is a low permeability conventional oil and gas reservoir that provides a good analogue, despite permeability and thickness being lower than wells in Phoenix area
 - It therefore represents as a good 'low-case'
- Most unconventionals are not appropriate as analogues since:
 - Buoyancy/capillary effects not a factor in UC's, hence hydrocarbon saturation is usually much higher
 - Matrix permeabilities are magnitudes <u>lower</u> than conventionals
 - Many UC's have natural fracture networks which can greatly enhance well productivity



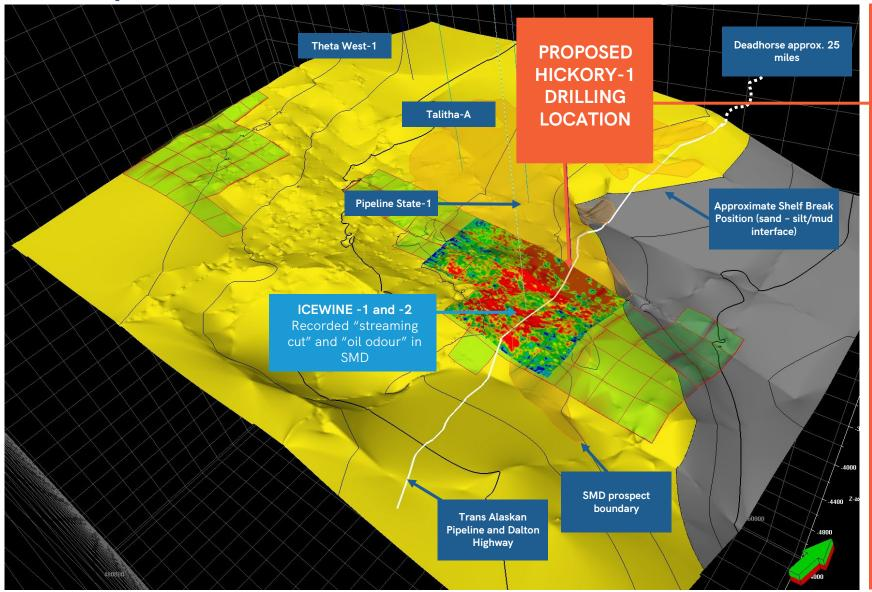
Codell analogue¹

- While the Codell has several similarities to Phoenix, it is lower in permeability and thickness
 - Despite this the Codell Sandstone continues to be developed, showing robust economics
- Thicker reservoir sections and higher permeability will result in higher IP30's, lower decline rates and significantly higher ultimate recoveries
- IP30 > 1,000 BOPD and EUR > 0.5 MMBO often being achieved when modern completion and optimal well orientations are utilized
- Horizontal well productivity is 7-14 times greater than vertical well productivity in the Codell

	Unit	CODELL SANDSTONE, DJ BASIN	PROJECT PHOENIX, NORTH SLOPE
Reservoir Properties			
Self-Sourced		No	No
Permeability	mD	0.004-0.1	0.02-0.5
Reservoir		Sandstone	Sandstone
Naturally Fractured		No	No
Gross Thickness	ft	30-100	1,000-2,000
Net Thickness	ft	20-45	> 500
Porosity	%	8-16	7-14
Water Saturation	%	30-50	25-50
Average Well Performance			
Initial Production Rate (Horizontal well IP30)	BOPD	500-1000	Target 750-1,500
Expected Ultimate Recovery	ММВО	0.3-0.6	Target 1-2
Initial Decline Rate	%/year	60-75%	Target 40-60%
Horizontal to Vertical Well IP30 ratio		7-14	Target 6-12

F. OPTIMAL DRILLING LOCATION

Hickory-1 vertical well to test SMD, SFS, BFF and KUP formations



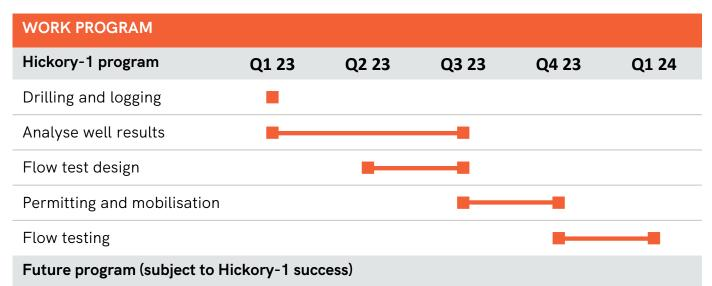
DRILLING LOCATION INFORMED BY AN ANAYSIS OF AN EXTENSIVE DATA SUITE

- Designed to appraise 6 stacked reservoir targets
- Closest position to Shelf Edge (SMD)
- Relative down-dip position within Phoenix acreage
- Success at the Hickory-1 location unlocks up-dip potential across the remaining Phoenix acreage
- Located in sweet spot of interpreted AVO anomalies, relative to Icewine-1 which from post-well analysis, was found to have been drilled outside of interpreted AVO anomalies
- Strategically located near to infrastructure:
 - Deadhorse North Slope services hub
 - Adjacent to Dalton Highway and Trans-Alaska pipeline
 - Immediate Export Route
 - Expediting future development
 - Minimising costs and environmental impact



FUTURE HICKORY-1 EXPLORATION SUCCESS SET TO UNLOCK FULL POTENTIAL ACROSS THE PHOENIX ACREAGE





- Analyse Hickory-1 flow test results
- Plan potential future well/s
- Drill delineation well and/or horizontal test well within Phoenix acreage
- Conduct additional development studies
- Access merits for acquisition of additional regional seismic data

PREMIUM EXPLORATION AND DEVELOPMENT EXPOSURE

High impact Alaskan exploration supported by conventional Texan production assets



HIGH IMPACT ALASKAN ACREAGE POSITION



INFRASTRUCTURE-LED EXPLORATION





CONTIGUOUS TO MULTI-BILLION BARREL OIL RESOURCE



PRODUCTION CASHFLOWS
SUPPORT FUTURE ACTIVITIES



CONTACTS



COMPANY:

Managing Director:

Ashley Gilbert

Registered Office:

Ground Floor, 516 Hay St, Subjaco WA 6008

Postal Address:

PO Box 352, Subiaco WA 6904

Telephone: +61 8 9485 0990 Facsimile: +61 8 9321 8990

SHARE REGISTRY:

ASX: Computershare

Investor Services Pty Ltd

ASX: 88E

AIM: Computershare

Investor Services Pty Ltd

AIM: 88E

BROKERS:

Australia

Euroz Hartleys Ltd As Corporate Advisor: Mr Dale Bryan + 61 8 9268 2829

United Kingdom

Cenkos Securities Plc As Nominated Adviser and Broker:

Mr Neil McDonald +44 (0)131 220 9771 / +44 (0)207 397 1953 Mr Derrick Lee +44 (0)131 220 9100 / +44 (0)207 397 8900

Investor Relations

Finlay Thomson: +44 (0) 7976 248471

WEBSITE:

www.88energy.com

THIS ANNOUNCEMENT HAS BEEN AUTHORISED BY THE BOARD.

APPENDIX A: PROJECT PHOENIX RESOURCES AND RESERVES

Formerly referred to as Icewine East

PROJECT PHOENIX ^{6,7}	Unrisked Net Entit	lement to 88E1	Prospective Oi	l Resources (N	/Mstb) ^{4,5}
Prospects (Probabilistic)	Low (1U)	Best (2U)	High (3U)	Mean	COS ³
Shelf Margin Delta (SMD A, B & C)	44	140	326	145	81%
Slope Fan Set (SFS)	24	84	217	89	50%
Basin Floor Fan (BFF)	75	341	930	358	50%
Kuparuk (KUP)	24	56	98	56	72%
Prospects Total				647 ²	

- 1.88 Energy net resources have been calculated using a 75.227% working interest and a 16.5% royalty.
- 2. The unrisked means, which have been arithmetically summed, are not representative of expected total from the prospects and implies a success case in all reservoir intervals. 88 Energy cautions that the arithmetically summed 1U estimate may be a conservative estimate and the arithmetically summed 3U estimate may be optimistic when compared to a statistical aggregation of probability distributions.
- 3. COS represents the geological chance of success as assessed by 88 Energy and reviewed and endorsed by LKA.
- 4. Prospects are subject to a phase risk (oil vs gas). Chance of oil has been assessed as 100% for all targets except for the Kuparuk Formation which has been assessed as 70%. Phase risk has not been applied to the unrisked numbers.
- 5. The Prospective Resources have not been adjusted for the chance of development. Quantifying the chance of development (COD) requires consideration of both economic and other contingencies, such as legal, regulatory, market access, political, social license, internal and external approvals and commitment to project finance and development timing. As many of these factors are outside the knowledge of LKA they must be used with caution.
- 6. Formerly referred to as Icewine East.
- 7. Please refer to the ASX announcement dated 23 August 2022 referencing "Project Icewine East Prospective Resource Estimate".
- 8. Refer to cautionary statement on slide 3