



10 December 2024

**ASX Announcement** 

# Green Bay Copper-Gold Project, Canada

# FireFly drills its best hole yet with assay of 86.3m at 3.7% CuEq<sub>(True thickness)</sub>

Latest drilling returns very thick intersections with exceptional grades, outlining a rich area of mineralistion which will form part of the next Resource update

## **KEY POINTS**

- Latest drilling at the Ming Mine within the Green Bay Project returns spectacular results which support the Company's strategy to continue growing the Resource (currently 59Mt at 2% CuEq; see ASX release dated 29 October 2024)
- There are two distinct styles of mineralisation at Ming; upper copper-gold rich Volcanogenic
   Massive Sulphide ('VMS') lenses above a broad copper footwall stringer zone ('FWZ')
- The latest drilling reveals strong FWZ mineralisation directly below the high-grade VMS;
   This has resulted in continuous copper-gold intersections which are both wide (~true thickness) and high-grade, including drill holes:
  - 86.3m @ 3.7% CuEq¹ (3.1% Cu & 0.6g/t Au) in hole MUG24-079
     Intersection includes two distinct VMS lodes grading 15.5m @ 4.6% CuEq and 9.9m @ 5.8% CuEq above a broad copper FWZ intersection with a high-grade core of 27.6m @ 5.3% CuEq
  - 76.3m @ 2.9% CuEq (2.4% Cu & 0.5g/t Au) in hole MUG24-073
     Intersection includes an upper VMS lode grading 20.1m @ 6.1% CuEq above multiple FWZ intersections including 24.0m @ 2.6% CuEq and 11.0m @ 2.4% CuEq
- Other notable assays received subsequent to the completion of the October 2024 Resource update include (~true thickness):
  - o 7.9m @ 3.8% CuEq (1.1% Cu & 2.9g/t Au) VMS zone MUG24-070
  - o 21.0m @ 1.8% CuEq and 21.9m @ 1.9% CuEq and 19.7m @ 2.0% CuEq FWZ zone MUG24-070
  - 50.9m @ 1.7% CuEq (1.6% Cu & 0.1g/t Au) FWZ zone MUG24-069
- Both the high-grade massive sulphide zones and broad footwall stringer zones remain open, with downhole geophysical surveys indicating likely extensions to the mineralisation

 $<sup>^{1}</sup>$  Metal equivalent for drill results reported in this release have been calculated at a copper price of US\$8,750/t, gold price of US\$2,500/oz, silver price of US\$25/oz and zinc price of US\$2,500/t. Metallurgical recoveries have been set at 95% for copper, 85% for precious metals and 50% for zinc.  $CuEq(\%) = Cu(\%) + (Au(g/t) \times 0.82190) + (Ag(g/t) \times 0.00822) + (Zn(\%) \times 0.15038$ . In the opinion of the Company, all elements included in the metal equivalent calculation have a reasonable potential to be sold and recovered based on current market conditions, metallurgical test work, and the Company's operational experience.



- Four rigs continue drilling underground as part of a fully-funded 130,000m drill campaign with a combined focus on both Resource growth and conversion infill
- The Company remains well-funded for its accelerated growth strategy with ~A\$88M in cash at the end of October 2024

**FireFly Managing Director Steve Parsons said:** "These exceptional new results highlight both the quality and ongoing growth potential at Green Bay.

"The results, which come from some of the deepest holes drilled to date, are world-class, demonstrating exceptionally high grades over huge true widths. They will be included in the next Resource update.

"The Resource remains open, and we will continue to add value through the drill bit by continuing to grow and infill what is already a high-grade and large-scale copper deposit".

FireFly Metals Ltd (ASX: FFM) ("Company" or "Firefly") is pleased to announce its best assays yet at the Green Bay copper-gold project

The results highlight the huge scope for ongoing growth in the Resource, which already stands at 59Mt @ 2% for 1.2Mt of contained copper metal equivalent.

These reported intersections were received after the October 2024 Resource update.

There are two distinct styles of mineralisation at the Ming underground mine at Green Bay. One comprises the upper copper-gold rich Volcanogenic Massive Sulphide ('VMS') lenses. This sits above a broad copper stringer zone known as the Footwall Zone ('FWZ').

Drilling at the margins of the current Resource show the development of a strong copper-rich footwall zone directly beneath the upper VMS lenses. In other parts of the deposit the separation of the VMS and FWZ can exceed 50 metres. **Their convergence has resulted in thick and consistent high-grade copper and gold intersections which are amongst the best mineralised results returned from the deposit to date.** Highlights include 86.3m @ 3.7% CuEq (~true thickness) made up of two separate VMS intersections of 15.5m @ 4.6% CuEq and 9.9m @ 5.8% CuEq above a thick FWZ mineralised zone with a core of 27.6m @ 5.3% CuEq.

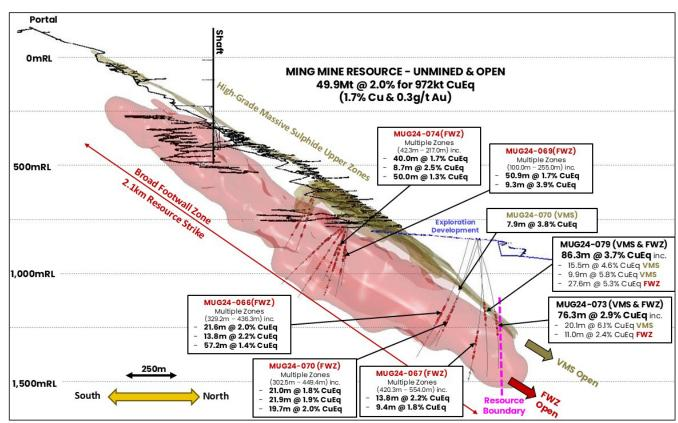
Both the high-grade massive sulphide zones and broad footwall stringer zones remain open, with downhole geophysical surveys indicating probable extensions to the mineralisation pointing to future resource growth.

The Company will continue with its strategy of Resource growth at Ming with exploration development continuing to position drill rigs to deliver Resource growth during 2025. Four rigs continue to drill underground as part of the fully-funded 130,000m campaign designed to deliver both additional Resource extensions and infill drilling to increase confidence in the Inferred areas of the current estimate.

FireFly is well funded with ~A\$88M in cash at the end of October 2024.







**Figure 1: Long Section through the Green Bay Ming underground mine** showing the location of FireFly's latest drill results from drilling of the high-grade VMS zone and the broad Footwall Zone. Key results from this release are highlighted. Drillhole assays >0.5% copper are shown in red.

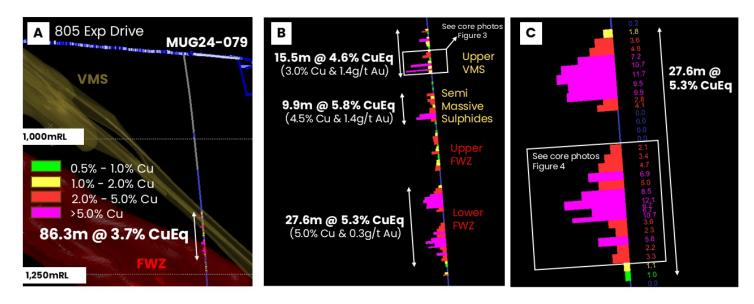


Figure 2: Assays for hole MUG24-079 (86.3m @ 3.7% CuEq) showing broad consistent high-grade copper and gold zones. A well-developed stringer zone is located just beneath the massive sulphide horizon. A) Location of hole MUG24-079 from the 805 exploration drive. B) Copper mineralisation by zone. C) Individual sampled copper grades for the lower footwall zone intersection of 27.6m @ 5.3% CuEq








Figure 3: Core photograph of a portion of the upper massive sulphide zone in hole MUG24-079 that graded 15.5m @ 4.6% CuEq (3.0% Cu & 1.4g/t Au). Copper and gold assays for individual samples are shown. See Figure 2B for location of the intersection.




Figure 4: Core Photograph showing broad consistent high-grade footwall zone copper mineralisation in drill hole MUG24-079 (357.95m to 371.4m). The mineralisation shown is part of a 27.6m @ 5.3% CuEq (5.0% Cu, 0.3g/t Au) intersection within a broader zone of 86.3m @ 3.7% CuEq (3.1% Cu & 0.6g/t Au). Sample boundaries are shown in orange. Individual copper grades are shown in white. See Figure 2C for the location of the intersection.

# **About the Drill Results**

Drilling at the Ming underground copper-gold mine recommenced following the acquisition of the Green Bay copper-gold project by FireFly in October 2023. In total, the Company has completed ~49,500m of diamond core to date from underground development.

Assays have been received for the first 84 holes drilled by FireFly. Logging and analysis of additional drill holes is ongoing, with details to be reported regularly as results are received.





There are two distinct styles of mineralisation present at the Green Bay Ming Mine, consisting of a series of upper copper-gold rich Volcanogenic Massive Sulphide ('VMS') lenses underlain by a broad copper stringer zone, known as the Footwall Zone ('FWZ').

The Footwall Zone is extensive, with the stringer mineralisation observed over thicknesses of ~150m and widths exceeding 200m. The known strike of the mineralisation defined to date is 2.1km and it remains open down-plunge.

Four drill rigs are currently operating underground, with the focus split between both extension / exploration (two rigs) and resource conversion drilling (two rigs).

Drilling results reported in this release were received after the data cutoff for the mineral Resource update reported on 29 October 2024 that saw the Resource increase by 42% to 59Mt @ 2% for 1.2Mt of CuEq metal.

Significant assay results are presented in **Appendix B** of this release.

# <u>Development Drive Drilling (from the 805L)</u>

This release contains results from a further 7 drill holes completed from the two northern-most drill platforms completed in the drill drive. All holes demonstrate the presence of both VMS and FWZ style mineralisation, confirming continuity of the mineralised system over a known strike of 2.1 km.

The drilling intersected a coherent stringer zone immediately beneath the high-grade copper-gold VMS horizons, resulting in broad consistent intersections that are amongst the highest metal accumulation (grade x width) results obtained from drilling at the Ming mine to date at 315.2 %m.

Significant intersections<sup>2</sup> from Resource drilling completed from the exploration drive include, but are not limited to:

# Hole MUG24-079 includes multiple mineralised zones of both VMS and FWZ:

- 86.3m @ 3.05% Cu, 0.6g/t Au, 4.9g/t Ag, 0.45% Zn (3.7% CuEq) from 290.3m (VMS & FWZ Stringer-style), including (~true thickness):
  - **15.5m** @ 3.04% Cu, 1.4g/t Au, 10.6g/t Ag, 2.16% Zn (**4.6% CuEq**) from 290.3m (VMS-style)
  - 9.9m @ 4.48% Cu, 1.4g/t Au, 8.1g/t Ag, 0.12% Zn (5.8% CuEq) from 312.7m (VMS-style)
  - o **27.6m** @ 4.98% Cu, 0.3g/t Au, 4.8g/t Ag, 0.12% Zn (**5.3% CuEq**) from 344.9m (FWZ Stringer-style)

#### Hole MUG24-073 includes multiple mineralised zones of both VMS and FWZ:

- 76.3m @ 2.4% Cu, 0.5g/t Au, 4.4g/t Ag, 0.1% Zn (2.9% CuEq) from 356m (VMS & FWZ stringer-style) including (~true thickness):
  - o 20.1m @ 4.93% Cu, 1.3g/t Au, 11.3g/t Ag, 0.23% Zn (6.1% CuEq) from 356m (VMS-style)
  - 24m @ 2.19% Cu, 0.4g/t Au, 3.1g/t Ag, 0.08% Zn (2.6% CuEq) from 381.3m (FWZ-style)
  - o **11m** @ 2.25% Cu, 0.1g/t Au, 2.2g/t Ag, 0.06% Zn (**2.4% CuEq**) from 415.5m (FWZ Stringer-style)

<sup>&</sup>lt;sup>2</sup> Holes are drilled perpendicular to the mineralisation and approximate true thickness.





## Hole MUG24-070 includes multiple mineralised zones (~true thickness):

- 7.9m @ 1.14% Cu, 2.9g/t Au, 20.1g/t Ag, 1.02% Zn (3.8% CuEq) from 232.5m (VMS-style)
- 21m @ 1.74% Cu, 0.1g/t Au, 1.6g/t Ag, 0.02% Zn (1.8% CuEq) from 336.5m (FWZ Stringer-style)
- 21.9m @ 1.86% Cu, 0.1g/t Au, 1.7g/t Ag, 0.02% Zn (1.9% CuEq) from 370.5m (FWZ Stringer-style)
- 19.7m @ 1.91% Cu, 0.1g/t Au, 2.1g/t Ag, 0.02% Zn (2.0% CuEq) from 406.1m (FWZ Stringer-style)

# Hole MUG24-067 includes multiple mineralised zones (~true thickness):

- 13.8m @ 2.08% Cu, 0.2g/t Au, 2.4g/t Ag, 0.02% Zn (2.2% CuEq) from 420.3m (FWZ Stringer-style)
- 9.4m @ 1.68% Cu, 0.1g/t Au, 1.8g/t Ag, 0.05% Zn (1.8% CuEq) from 446.3m (FWZ Stringer-style)
- 9.8m @ 1.54% Cu, 0.1g/t Au, 1.5g/t Ag, 0.01% Zn (1.6% CuEq) from 463.7m (FWZ Stringer-style)

# Hole MUG24-066 includes multiple mineralised zones (~true thickness):

- 21.6m @ 1.85% Cu, 0.1g/t Au, 1.9g/t Ag, 0.02% Zn (2.0% CuEq) from 329.2m (FW Stringer-style)
- 57.2m @ 1.36% Cu, 1.7g/t Ag, 0.02% Zn (1.4% CuEq) from 363.2m (FWZ Stringer-style) including:
  - **5.5m** @ 2.71% Cu, 0g/t Au, 2.8g/t Ag, 0.09% Zn (**2.8% CuEq**) from 363.2m (FW Stringer-style)
  - 6.4m @ 2.27% Cu, 0.2g/t Au, 3g/t Ag, 0.01% Zn (2.4% CuEq) from 414m (FW Stringer-style)

# Resource Conversion Drilling (from the 620 & 750 Levels)

Two drill rigs continue resource conversion drilling underground at Ming with the infill drilling to upgrade the Resource classification from Inferred to the Measured and Indicated categories. Drilling is being undertaken from historically mined development in the upper mine.

Significant intersections<sup>3</sup> from Resource drilling completed for conversion from Inferred to the higher confidence Indicated category include, but are not limited to:

# Hole MUG24-074 includes multiple mineralised zones (~true thickness):

- 50m @ 1.21% Cu, 0.1g/t Au, 1.2g/t Ag, 0.02% Zn (1.3% CuEq) from 59m (FWZ Stringer-style)
- 8.7m @ 2.38% Cu, 0.2g/t Au, 2.3g/t Ag, 0% Zn (2.5% CuEq) from 128.3m (FWZ Stringer-style)
- **12m** @ 1.57% Cu, 0.1g/t Au, 1.3g/t Ag, 0.02% Zn (**1.7% CuEq**) from 147m (FWZ Stringer-style)
- 40m @ 1.56% Cu, 0.1g/t Au, 1.7g/t Ag, 0.01% Zn (1.7% CuEq) from 177m (FWZ Stringer-style)

#### Hole MUG24-069 includes multiple mineralised zones (~true thickness):

- 6m @ 1.65% Cu, 0.1g/t Au, 2.3g/t Ag, 0.07% Zn (1.8% CuEq) from 100m (FWZ Stringer-style)
- 50.9m @ 1.56% Cu, 0.1g/t Au, 2.2g/t Ag, 0.03% Zn (1.7% CuEq) from 124m (FWZ Stringer-style) including:
  - **8m** @ 3.07% Cu, 0.1g/t Au, 4g/t Ag, 0.08% Zn (**3.2% CuEq**) from 132m (FWZ Stringer-style)
  - 5.4m @ 2.67% Cu, 0.2g/t Au, 3.8g/t Ag, 0.01% Zn (2.9% CuEq) from 169.4m (FWZ Stringer-style)
- 9.3m @ 3.41% Cu, 0.2g/t Au, 4.3g/t Ag, 0.01% Zn (3.6% CuEq) from 190.7m (FWZ Stringer-style)

## <u>Hole MUG24-075</u> includes multiple mineralised zones(~true thickness):

- 3.1m @ 3.63% Cu, 0.5g/t Au, 8.2g/t Ag, 0.56% Zn (4.2% CuEq) from 4.8m (FWZ Stringer-style)
- 25.3m @ 1.5% Cu, 0.1g/t Au, 2.2g/t Ag, 0.02% Zn (1.6% CuEq) from 243.1m (FWZ Stringer-style)

<sup>&</sup>lt;sup>3</sup> Holes are drilled perpendicular to the mineralisation and approximate true thickness.





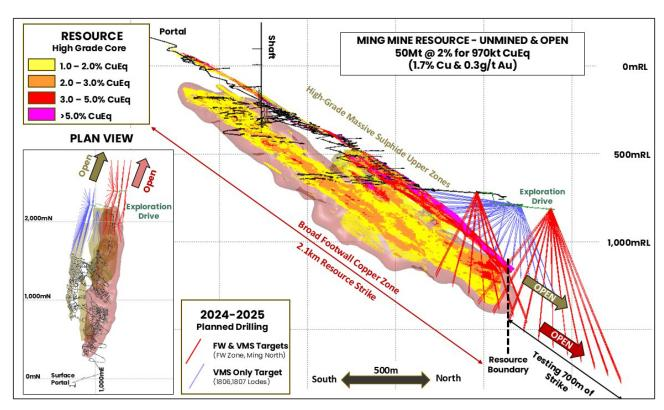
# **Forward Work Plan**

Near-term activities at the Green Bay copper-gold project will continue to focus on three key areas: **Resource Growth**, **Discovery** and **Operational Upscaling**.

Drilling reported in this release confirms that mineralisation at the Ming mine remains open beyond the 59Mt @ 2% CuEq Resource reported by the Company on 29 October 2024. As such, FireFly will continue with its low-cost rapid resource growth strategy, with the underground exploration drill drive to be extended to allow effective drill testing down plunge as well as discovery drilling utilising DHEM for new parallel and repeat lodes at the Ming deposit during 2025.

Four drill rigs remain underground at the Ming mine to ensure the growth objectives are delivered. To date, ~49,500m of the planned 130,000m drill program has been completed. The remainder of the underground drill program for 2024-2025 has three clear strategic components:

- **Resource extension:** Test the down-plunge continuation of both the high-grade copper-gold VMS zones as well as the broad footwall copper stringer zone: ~35,000m of drilling (**Figure 5**);
- Infill drilling: Convert inferred areas of the Resource to indicated for inclusion in future mining studies: ~35,000m of drilling; and
- **Discovery drilling:** Drilling to explore for parallel high-grade VMS lodes and additional broad footwall stringer-style mineralisation and possible high grade 'feeder' zone style mineralisation within 600m of the underground infrastructure: ~10,000m of drilling.



**Figure 5: Planned 2024-2025 Resource extensions drilling at the Ming mine.** This is expected to add additional high-grade VMS as well as broad footwall stringer extensions to the Resource. Note that new discovery drilling and infill drilling is not shown on this image, only extension drilling.





Regional exploration will accelerate in early 2025 with surface drilling to commence in the new year. To date, works completed include regional geophysical surveys (VTEM, gravity), surface prospecting and target generation. Drilling will initially focus on the historical mines within 5km of the Ming deposit that contain unmined intersections such as 25.0m @ 4.1% CuEq (4.7g/t gold and 0.23% copper).<sup>4</sup> Data compilation for the newly acquired Tilt Cove property is in progress with numerous compelling copper and gold targets for exploration evident.

Work on engineering studies continues to evaluate various scenarios for an up-scaled restart to operations, which will incorporate the expected 2025 resource updates once finalised. With the huge success of the drilling programs to date the Company does not want to limit the size of any future potential upscaled mining operation until it has completed the next phase of growth drilling.

The Company remains well funded to deliver the fast-growth strategy with ~A\$88M in cash at the end of October 2024.

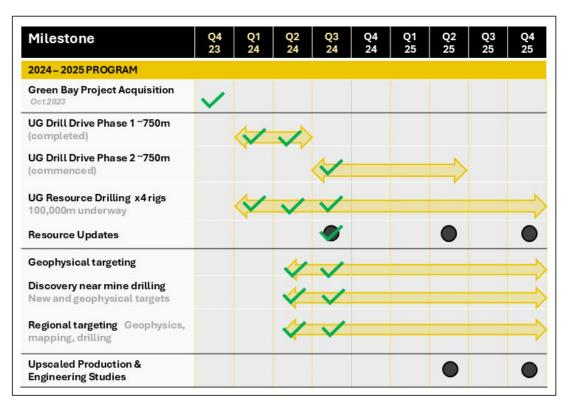


Figure 6: Key 2024-2025 milestones for the Green Bay Copper-Gold Project. Please note that timelines are indicative and may be subject to change.

Steve Parsons	Media
Managing Director	Paul Armstrong
FireFly Metals Ltd	Read Corporate
+61 8 9220 9030	+61 8 9388 1474

<sup>&</sup>lt;sup>4</sup> Refer to ASX release dated 22 August 2024 for further details on historical drill results and regional targets at the Green Bay copper-gold project.





## ABOUT FIREFLY METALS

FireFly Metals Ltd (formerly AuTECO Minerals Ltd) (ASX:FFM) is an emerging copper-gold company focused on advancing the high-grade Green Bay Copper-Gold project in Newfoundland, Canada. The **Green Bay Copper-Gold Project** currently hosts a mineral resource prepared in accordance with the JORC Code (2012 Edition) of **59Mt at 2% for 1.2Mt CuEq**. The Company has a clear strategy to rapidly grow the copper-gold resource to demonstrate a globally significant copper-gold asset. FireFly has commenced a 130,000m diamond drilling program.

FireFly holds a 70% interest in the high-grade **Pickle Crow Gold Project** in Ontario. The current Inferred Resource stands at **11.9Mt at 7.2g/t for 2.8Moz gold**, with exceptional discovery potential on the 500km<sup>2</sup> tenement holding.

The Company also holds a 90% interest in the **Limestone Well Vanadium-Titanium Project** in Western Australia.

For further information regarding FireFly Metals Ltd please visit the ASX platform (ASX:FFM) or the Company's website <a href="https://www.fireflymetals.com.au">www.fireflymetals.com.au</a>

## **COMPLIANCE STATEMENTS**

# Mineral Resources Estimate – Green Bay Copper-Gold Project

The Mineral Resource Estimate for the Green Bay Copper-Gold Project referred to in this announcement was first reported in the Company's ASX release dated 29 October 2024, titled "Resource increases 42% to 1.2Mt of contained metal at 2% Copper Eq". Refer to **Appendix A** of this announcement.

# Mineral Resources Estimate – Pickle Crow Project

The Mineral Resource Estimate for the Pickle Crow Project referred to in this announcement was first reported in the Company's ASX release dated 4 May 2023, titled "High-Grade Inferred Gold Resource Grows to 2.8Moz at 7.2g/t".

#### **Metal equivalents**

Metal equivalents for the exploration results have been calculated at a copper price of US\$8,750/t, gold price of US\$2,500/oz, silver price of US\$25/oz and zinc price of US\$2,500/t. Individual grades for the metals are set out at **Appendix B** of this announcement.

Metallurgical factors have been applied to the metal equivalent calculation. Copper recovery used was 95%. Historical production at the Ming Mine has a documented copper recovery of ~96%. Precious metal metallurgical recovery was assumed at 85% based on historical recoveries achieved at the Ming mine in addition to historical metallurgical test work to increase recoveries. Zinc recovery is applied at 50% based on historical processing and potential upgrades to the mineral processing facility.

In the opinion of the Company, all elements included in the metal equivalent calculation have a reasonable potential to be sold and recovered based on current market conditions, metallurgical test work, and the Company's operational experience.





Copper equivalent was calculated based on the formula  $CuEq(\%) = Cu(\%) + (Au(g/t) \times 0.82190) + (Ag(g/t) \times 0.00822) + (Zn(\%) \times 0.15038)$ .

## **Exploration results**

Previously reported exploration results at the Green Bay Project referred to in this announcement were first reported in accordance with ASX Listing Rule 5.7 in FireFly's ASX releases dated 31 August 2023, 11 December 2023, 16 January 2024, 4 March 2024, 21 March 2024, 29 April 2024, 19 June 2024, 3 September 2024, 16 September 2024 and 3 October 2024.

## **Compliance Statements**

FireFly confirms that it is not aware of any new information or data that materially affects the information included in the original announcements and that all material assumptions and technical parameters underpinning the estimates in the original announcements continue to apply and have not materially changed. The Company confirms that the form and context in which the Competent Persons' findings are presented have not been materially modified from the original market announcement.

# **COMPETENT PERSONS STATEMENT**

The information in this release that relates to new Exploration Results is based on information compiled by Mr Darren Cooke, a Competent Person who is a member of the Australasian Institute of Geoscientists. Mr Cooke is a full-time employee of FireFly Metals Ltd and holds securities in FireFly Metals Ltd. Mr Cooke has sufficient experience that is relevant to the style of mineralisation and type of deposit under consideration and to the activity being undertaken to qualify as a Competent Person as defined in the 2012 Edition of the 'Australasian Code for the Reporting of Exploration Results, Mineral Resources and Ore Reserves'. Mr Cooke consents to the inclusion in the report of the matters based on his information in the form and context in which it appears.

# FORWARD LOOKING INFORMATION

This announcement may contain certain forward-looking statements and projections, including statements regarding FireFly's plans, forecasts and projections with respect to its mineral properties and programs. Although the forward-looking statements contained in this release reflect management's current beliefs based upon information currently available to management and based upon what management believes to be reasonable assumptions, such forward looking statements/projections are estimates for discussion purposes only and should not be relied upon. They are not guarantees of future performance and involve known and unknown risks, uncertainties and other factors many of which are beyond the control of the Company. The forward-looking statements/projections are inherently uncertain and may therefore differ materially from results ultimately achieved. For example, there can be no assurance that FireFly will be able to confirm the presence of Mineral Resources or Ore Reserves, that FireFly plans for development of its mineral properties will proceed, that any mineralisation will prove to be economic, or that a mine will be successfully developed on any of FireFly's mineral properties. The performance of FireFly may be influenced by a number of factors which are outside the control of the Company, its directors, staff or contractors. The Company does not make any representations





and provides no warranties concerning the accuracy of the projections, and disclaims any obligation to update or revise any forward looking statements/projects based on new information, future events or otherwise except to the extent required by applicable laws.

# APPENDIX A - Green Bay Copper-Gold Project Mineral Resources

Ming Deposit Mineral Resource Estimate

	IV	IEASURE	D	I	NDICATE	D	ı	NFERRE	)	тот	AL RESO	JRCE
	Tonnes	Grade	Metal	Tonnes	Grade	Metal	Tonnes	Grade	Metal	Tonnes	Grade	Metal
Copper		1.7%	77kt		1.6%	266kt		1.7%	482kt		1.7%	825kt
Gold	4.7Mt	0.3g/t	45koz	16.8Mt	0.3g/t	145koz	28.3Mt	0.4g/t	338koz	49.9Mt	0.3g/t	528koz
Silver		2.3g/t	0.3Moz		2.4g/t	1.3Moz		3.3g/t	3.0Moz		2.9g/t	4.6Moz
CuEq	4.7Mt	1.9%	89kt	16.8Mt	1.8%	307kt	28.3Mt	2.0%	576kt	49.9Mt	2.0%	972kt

#### <u>Little Deer Mineral Resource Estimate</u>

	M	IEASUREI	D	I	NDICATE	D	1	NFERRE	)	тот	AL RESOL	JRCE
	Tonnes	Grade	Metal	Tonnes	Grade	Metal	Tonnes	Grade	Metal	Tonnes	Grade	Metal
Copper		-	-		2.1%	61kt		1.8%	110kt		1.9%	172kt
Gold	-	-	-	2.9Mt	0.1g/t	9koz	6.2Mt	0.1g/t	10koz	9.1Mt	0.1g/t	19koz
Silver		-	-		3.4g/t	0.3Moz		2.2g/t	0.4Moz		2.6g/t	0.7Moz
CuEq		-		2.9Mt	2.2%	65kt	6.2Mt	1.8%	114kt	9.1Mt	2.0%	178kt

# **GREEN BAY PROJECT TOTAL MINERAL RESOURCE ESTIMATE**

	IV	1EASURE	D	I	NDICATE	D	I	NFERRED	)	тот	AL RESOL	JRCE
	Tonnes	Grade	Metal	Tonnes	Grade	Metal	Tonnes	Grade	Metal	Tonnes	Grade	Metal
Copper		1.7%	77kt		1.7%	328kt		1.7%	592kt		1.7%	997kt
Gold	4.7Mt	0.3g/t	45koz	19.7Mt	0.2g/t	154koz	34.5Mt	0.3g/t	348koz	58.9Mt	0.3g/t	547koz
Silver		2.3g/t	0.3Moz		2.6g/t	1.6Moz		3.1g/t	3.4Moz		2.8g/t	5.4Moz
CuEq	4.7Mt	1.9%	89kt	19.7Mt	1.9%	371kt	34.5Mt	2.0%	690kt	58.9Mt	2.0%	1,150kt

- 1. Refer to ASX release dated 29 October 2024 for full details on the Mineral Resource Estimate.
- 2. FireFly Metals Ltd Resources for the Green Bay Copper-Gold project, incorporating the Ming Deposit and Little Deer Complex, are reported in accordance with the JORC Code (2012 Edition).
- 3. Mineral resources have been reported at a 1.0% copper cut-off grade.
- 4. Metal equivalents for the Resource Estimate has been calculated at a copper price of US\$8,750/t, gold price of US\$2,500/oz and silver price of US\$25/oz. Metallurgical recoveries have been set at 95% for copper and 85% for both gold and silver. CuEq(%) = Cu(%) + (Au(g/t) x 0.82190) + (Ag(g/t) X 0.00822). In the opinion of the Company, all elements included in the metal equivalent calculation have a reasonable potential to be sold and recovered based on current market conditions, metallurgical test work, and the Company's operational experience.
- 5. Totals may vary due to rounding.





# **APPENDIX B - Significant Intersection Table**

Collar co-ordinates and orientation are listed in the local Ming Mine grid, which is rotated +35 degrees from NAD83 True North. Significant intersections reported are those above a 1% copper cut-off or 0.5g/t gold, and contain a maximum of 6 metres of internal waste. Please refer to the compliance statement for further details on parameters used in the copper equivalent calculation. All results are approximate true thickness.

<b>Hole Number</b>	Easting	Northing	RL	Azi	Dip	Drilled	From	То	Width		Asso	ıy		CuEq
						Length (m)	(m)	(m)	(m)	Cu %	Au g/t	Ag g/t	Zn %	%
MUG24_054	996	1,248	-610	116	-43	420	242.2	245.3	3.1	1.28	0.1	2.0	0.03	1.40
							252.6	255.6	3.0	1.72	0.2	2.8	0.02	1.94
							303.0	305.0	2.0	1.16	0.1	1.9	0.01	1.29
MUG24_056	1,071	1,384	-765	185	-39	423	42.1	60.0	18.0	1.17	0.1	1.1	0.01	1.23
							77.0	81.0	4.0	1.52	0.1	1.9	0.03	1.62
							107.0	122.0	15.0	1.23	0.1	1.3	0.02	1.33
							231.8	234.7	2.9	1.07	0.2	1.3	0.01	1.21
							244.0	246.0	2.0	1.79	0.1	2.0	0.01	1.85
							254.0	256.0	2.0	1.76	0.1	2.5	0.02	1.84
MUG24_059	1,071	1,384	-765	149	-29	354	164.0	165.5	1.4	2.67	0.2	6.0	0.04	2.92
							181.0	190.1	9.1	1.27	0.1	1.7	0.01	1.40
							249.0	253.8	4.8	1.08	0.1	1.9	0.02	1.20
MUG24_061	1,071	1,384	-765	187	-55	417	38.0	53.6	15.6	1.64	0.1	1.5	0.02	1.71
							61.4	64.4	3.0	1.42	0.1	1.3	0.02	1.48
							106.8	119.0	12.3	1.17	0.1	1.1	0.01	1.25
							151.3	158.3	7.0	1.49	0.1	1.7	0.01	1.58
							190.0	199.0	9.0	3.69	0.2	5.0	0.02	3.88
							203.9	205.9	2.0	1.67	0.3	4.6	0.02	1.98
							228.0	230.0	2.0	1.38	0.0	1.7	0.01	1.40
							246.0	248.0	2.0	2.96	0.1	3.3	0.02	3.03
							255.0	258.0	3.0	2.89	0.0	2.9	0.01	2.95





Hole Number	Easting	Northing	RL	Azi	Dip	Drilled	From	То	Width		Asso	ıy		CuEq
						Length (m)	(m)	(m)	(m)	Cu %	Au g/t	Ag g/t	Zn %	%
MUG24_064	1,071	1,384	-765	128	-48	357	158.0	161.8	3.8	1.39	0.2	2.1	0.04	1.54
							166.0	168.9	2.8	1.98	0.2	3.6	0.01	2.14
							180.0	182.0	2.0	1.35	0.1	1.7	0.02	1.49
MUG24_066	1,223	1,924	-842	166	-76	582	209.7	213.8	4.1	1.04	2.1	15.2	0.58	2.98
							329.2	350.7	21.6	1.85	0.1	1.9	0.02	1.96
							363.2	420.3	57.2	1.36	0.0	1.7	0.02	1.41
						Including	363.2	368.6	5.5	2.71	0.0	2.8	0.09	2.78
						Including	414.0	420.3	6.4	2.27	0.2	3.0	0.01	2.42
							432.8	436.3	3.5	3.18	0.2	5.1	0.01	3.37
MUG24_067	1,234	1,974	-846	15	-83	636	420.3	434.0	13.8	2.08	0.2	2.4	0.02	2.24
							446.3	455.7	9.4	1.68	0.1	1.8	0.05	1.76
						Including	446.3	448.0	1.8	2.29	0.1	2.3	0.01	2.41
						Including	451.7	455.7	4.0	2.47	0.1	2.7	0.11	2.57
							463.7	473.5	9.8	1.54	0.1	1.5	0.01	1.60
							505.1	507.0	1.9	1.71	0.2	2.0	0.01	1.91
							515.9	522.9	7.0	1.33	0.1	1.5	0.01	1.39
							538.5	547.0	8.5	1.32	0.1	2.1	0.01	1.44
							552.0	554.0	2.0	1.14	0.0	1.9	0.03	1.19
MUG24_068	1,200	1,965	-839	175	-73	15	No signifi	cant Assa	ys – Hole a	bandoned d	ue to collar d	eviation at se	etup	
MUG24_069	1,071	1,384	-765	110	-63	384	100.0	106.0	6.0	1.65	0.1	2.3	0.07	1.77
							124.0	174.9	50.9	1.56	0.1	2.2	0.03	1.65
						Including	132.0	140.0	8.0	3.07	0.1	4.0	0.08	3.22
						Including	169.4	174.9	5.4	2.67	0.2	3.8	0.01	2.88
							190.7	199.9	9.3	3.41	0.2	4.3	0.01	3.60
							242.0	255.0	13.1	1.06	0.0	1.5	0.01	1.10
MUG24_070	1,200	1,965	-839	175	-73	531	232.5	240.4	7.9	1.14	2.9	20.1	1.02	3.84
							302.5	304.2	1.7	1.59	0.2	1.9	0.11	1.78
							322.0	328.0	6.0	1.60	0.2	1.7	0.01	1.75



Hole Number	Easting	Northing	RL	Azi	Dip	Drilled	From	То	Width		Asso	ıy		CuEq
						Length (m)	(m)	(m)	(m)	Cu %	Au g/t	Ag g/t	Zn %	%
MUG24_070							336.5	357.4	21.0	1.74	0.1	1.6	0.02	1.82
continued							370.5	392.4	21.9	1.86	0.1	1.7	0.02	1.92
							406.1	425.8	19.7	1.91	0.1	2.1	0.02	2.01
MUG24_071	1,071	1,384	-765	105	-58	351	181.7	186.2	4.5	1.64	0.5	4.1	0.02	2.04
MUG24_072	1,292	1,964	-843	163	-70	552	411.0	429.0	18.0	1.18	0.2	1.9	0.02	1.33
MUG24_073	1,140	1,973	-844	2	-71	609	356.0	432.3	76.3	2.40	0.5	4.4	0.10	2.87
						Including	356.0	376.1	20.1	4.93	1.3	11.3	0.23	6.13
						Including	381.3	405.3	24.0	2.19	0.4	3.1	0.08	2.57
						Including	415.5	426.5	11.0	2.25	0.1	2.2	0.06	2.39
MUG24_074	1,071	1,384	-765	149	-69	360	42.3	47.3	5.0	2.56	0.2	2.8	0.03	2.75
							59.0	109.0	50.0	1.21	0.1	1.2	0.02	1.27
							128.3	137.0	8.7	2.38	0.2	2.3	0.04	2.54
							147.0	159.0	12.0	1.57	0.1	1.3	0.02	1.66
							177.0	217.0	40.0	1.56	0.1	1.7	0.01	1.67
MUG24_075	996	1,248	-610	127	-41	420	4.8	7.9	3.1	3.63	0.5	8.2	0.56	4.22
							24.6	26.6	2.0	1.47	0.2	3.6	0.20	1.73
							81.7	84.7	3.0	1.59	0.3	2.3	0.03	1.86
							243.1	268.4	25.3	1.50	0.1	2.2	0.02	1.58
MUG24_079	1,144	1,975	-844	15	-81	636.1	290.3	376.6	86.3	3.05	0.6	4.9	0.45	3.65
						Including	290.3	305.8	15.5	3.04	1.4	10.6	2.16	4.63
						Including	312.7	322.6	9.9	4.48	1.4	8.1	0.12	5.75
						Including	344.9	372.4	27.6	4.98	0.3	4.8	0.12	5.32
							393.0	395.9	2.9	1.77	0.2	2.8	0.25	2.01
							401.9	403.6	1.7	3.26	0.3	3.0	0.07	3.51





# APPENDIX C - JORC CODE, 2012 EDITION

# Table 1

Section 1 - Sampling Techniques and Data (Criteria in this section apply to all succeeding sections)

Criteria	JORC Code explanation	Commentary
Sampling techniques	<ul> <li>Nature and quality of sampling (eg cut channels, random chips, or specific specialised industry standard measurement tools appropriate to the minerals under investigation, such as down hole gamma sondes, or handheld XRF instruments, etc). These examples should not be taken as limiting the broad meaning of sampling.</li> <li>Include reference to measures taken to ensure sample representivity and the appropriate calibration of any measurement tools or systems used.</li> <li>Aspects of the determination of mineralisation that are Material to the Public Report.</li> <li>In cases where 'industry standard' work has been done this would be relatively simple (eg 'reverse circulation drilling was used to obtain 1m samples from which 3 kg was pulverised to produce a 30 g charge for fire assay'). In other cases, more explanation may be required, such as where there is coarse gold that has inherent sampling problems. Unusual commodities or mineralisation types (eg submarine nodules) may warrant disclosure of detailed information.</li> </ul>	<ul> <li>All current drilling conducted at the Ming Mine site was completed under the supervision of a registered professional geologist as a Qualified Person (QP) who is responsible and accountable for the planning, execution, and supervision of all exploration activity as well as the implementation of quality assurance programs and reporting.</li> <li>All FireFly drilling reported is NQ2 (47.8 mm diameter).</li> <li>The following is a summary of the core sampling procedure: <ul> <li>All sample collection, core logging, and specific gravity determinations were completed by FireFly under the supervision of a professionally qualified registered geologist.</li> <li>NQ core was marked for splitting during logging and is sawn using a diamond core saw with a mounted jig to assure the core is cut lengthwise into equal halves. Whole core sampling was used for BQ grade control core.</li> <li>Half of the cut core is placed in clean individual plastic bags with the appropriate sample tag.</li> <li>QA/QC samples are inserted into the sample stream at prescribed intervals.</li> <li>The samples are then placed in rice bags for shipment to the offsite laboratory's facility.</li> <li>The remaining half of the core is retained and incorporated into FireFly's secure, core library located on the property.</li> </ul> </li> <li>All FireFly drill analysis was completed at ISO-certified Eastern Analytical laboratories. The samples are dried, crushed, and pulverised. Samples are crushed to approximately -10 mesh and split using a riffle splitter to approximately 300 g. A ring mill is used to pulverize the sample split to 98% passing -150 mesh. Sample pulps and rejects are picked up at Eastern by FireFly staff and returned directly to the Project site. Sample rejects are securely stored at the FireFly site.</li> </ul>
Drilling techniques	<ul> <li>Drill type (eg core, reverse circulation, open-hole hammer, rotary air blast, auger, Bangka, sonic, etc) and details (eg core diameter, triple or standard tube, depth of diamond tails, face-</li> </ul>	<ul> <li>Drill type is diamond core.</li> <li>Holes reported in this release were NQ2 (47.8 mm diameter).</li> </ul>



Criteria	JORC Code explanation	Commentary
	sampling bit or other type, whether core is oriented and if so, by what method, etc).	
Drill sample recovery	<ul> <li>Method of recording and assessing core and chip sample recoveries and results assessed.</li> <li>Measures taken to maximise sample recovery and ensure representative nature of the samples.</li> <li>Whether a relationship exists between sample recovery and grade and whether sample bias may have occurred due to preferential loss/gain of fine/coarse material.</li> </ul>	<ul> <li>Recoveries are measured via measurement of the core between blocks.</li> <li>Core loss is measured as a percentage of recovered length.</li> </ul>
Logging	<ul> <li>Whether core and chip samples have been geologically and geotechnically logged to a level of detail to support appropriate Mineral Resource estimation, mining studies and metallurgical studies.</li> <li>Whether logging is qualitative or quantitative in nature. Core (or costean, channel, etc) photography.</li> <li>The total length and percentage of the relevant intersections logged.</li> </ul>	<ul> <li>The following steps are completed during the core logging procedure:</li> <li>Sample security and chain of custody start with the removal of core from the core tube and boxing of drill core at the drill site.</li> <li>The boxed core remains under the custody of the drill contractor until it is transported from the drill to the secure onsite core facility.</li> <li>Core boxes are opened and inspected to ensure correct boxing and labelling of the core by the drill contractor.</li> <li>The drill core is geologically logged, photographed, and then marked and tagged for sampling and splitting.</li> <li>Core logging describes variations in lithology, alteration, and mineralization.</li> <li>Data associated with core logging and related assay results and other downhole information including orientation surveys are recorded in Fusion™ by Century System.</li> <li>Measured parameters include structural orientation with respect to core axis, lost core as a percentage of recovered length, and fracture density which are determined by the intensity and thickness of mineralization at specific intervals.</li> <li>Each core sample is assigned a tag with a unique identifying number. Sample lengths are typically one metre but can be depending on zone mineralogy and boundaries.</li> <li>Sample core that is not mineralized is marked in 1.5 metre lengths.</li> <li>Wing samples are marked at 0.5 metres and sampled at the extremities of mineralized intervals to ensure anomalous grades do not continue into the surrounding wall rock.</li> </ul>



#### Criteria **JORC Code explanation** Commentary Sub-sampling If core, whether cut or sawn and • All FireFly drilling is NQ2. techniques and whether quarter, half or all core taken. The NQ2 diameter the core was sawn in half sample If non-core, whether riffled, tube following a sample cutting line determined by preparation sampled, rotary split, etc and whether geologists during logging and submitted for sampled wet or dry. analysis on nominal 1m intervals or defined by geological boundaries determined by the logging For all sample types, the nature, quality geologist. and appropriateness of the sample preparation technique. Each core sample is assigned a tag with a unique identifying number. Sample lengths are typically Quality control procedures adopted for one metre but can be depending on zone all sub-sampling stages to maximise mineralogy and boundaries. representivity of samples. Wing samples are marked at 0.5 metres and Measures taken to ensure that the sampled at the extremities of mineralized intervals sampling is representative of the in-situ to ensure anomalous grades do not continue into material collected, including for the surrounding wall rock. instance results for field duplicate/second-half sampling. This sampling technique is industry standard and deemed appropriate. Whether sample sizes are appropriate to the grain size of the material being sampled. **Quality of assay** The nature, quality and appropriateness Samples are delivered to the Eastern Analytical data and of the assaying and laboratory independent accredited laboratory by bonded laboratory tests procedures used and whether the courier, where the samples are dried, crushed, and technique is considered partial or total. pulverized. Samples are crushed to approximately -10 mesh and split using a riffle splitter to For geophysical tools, spectrometers, approximately 300 g. A ring mill is used to handheld XRF instruments, etc, the pulverize the sample split to 98% passing -150 parameters used in determining the mesh. Sample pulps and rejects are picked up at analysis including instrument make and Eastern Analytical by FireFly staff and returned model, reading times, calibrations directly to the Project site. factors applied and their derivation, etc. All results reported in this release were analysed Nature of quality control procedures by Eastern Analytical in Springdale, NL. adopted (eg standards, blanks, 34 elements were determined by Inductively duplicates, external laboratory checks) and whether acceptable levels of Coupled Plasma (ICP). A 200mg subsample is accuracy (i.e. lack of bias) and totally dissolved in four acids and analysed by precision have been established. ICP-OES. Gold assays were determined by fire assay with atomic adsorption finish. As part of the QA/QC program duplicate, blank and Certified Reference Material (CRM) samples are inserted alternately, one per ten samples. In addition to the Company QAQC samples (described earlier) included within the batch the laboratory included its own CRM's (Certified Reference Materials), blanks and duplicates. Sample assay results continue to be evaluated through control charts, log sheets, sample logbook and signed assay certificates to determine the nature of any anomalies or failures, and failures were re-assayed at the laboratory. Sample preparation, analytical procedures and QA/QC used on the property were reviewed by independent consultants WSP, stating in their

report that sampling practices and QA/QC meet



Criteria	JORC Code explanation	Commentary
		industry standards and display acceptable levels of accuracy and precision.
Verification of sampling and assaying	<ul> <li>The verification of significant intersections by either independent or alternative company personnel.</li> <li>The use of twinned holes.</li> <li>Documentation of primary data, data entry procedures, data verification, data storage (physical and electronic) protocols.</li> <li>Discuss any adjustment to assay data.</li> </ul>	<ul> <li>There are no purpose twinned holes in the dataset but a comparison of the results of different drilling generations showed that results were comparable.</li> <li>All logging data was completed, core marked up, logging and sampling data was entered directly into the MX deposit database.</li> <li>The logged data is stored on the site server directly.</li> <li>FireFly is not aware of any adjustments made by Rambler to the assay data. WSP completed an independent audit where a representative number of assay certificates were compared to digital assay database and no discrepancies were found.</li> </ul>
Location of data points	<ul> <li>Accuracy and quality of surveys used to locate drill holes (collar and down-hole surveys), trenches, mine workings and other locations used in Mineral Resource estimation.</li> <li>Specification of the grid system used.</li> <li>Quality and adequacy of topographic control.</li> </ul>	<ul> <li>Drill collars were surveyed by the FireFly mine survey crew upon completion of the drill program.</li> <li>The set-ups for the underground drill collars were</li> </ul>
Data spacing and distribution	<ul> <li>Data spacing for reporting of Exploration Results.</li> <li>Whether the data spacing, and distribution is sufficient to establish the degree of geological and grade continuity appropriate for the Mineral Resource and Ore Reserve estimation procedure(s) and classifications applied.</li> <li>Whether sample compositing has been applied.</li> </ul>	





Criteria	JORC Code explanation	Commentary
Orientation of data in relation to geological structure	<ul> <li>Whether the orientation of sampling achieves unbiased sampling of possible structures and the extent to which this is known, considering the deposit type.</li> <li>If the relationship between the drilling orientation and the orientation of key mineralised structures is considered to have introduced a sampling bias, this should be assessed and reported if material.</li> </ul>	Underground drill hole orientation was sub- perpendicular to the mineralisation but variable in places where low angle drilling to the mineralisation has been completed in zones without suitable drilling platforms.
Sample security	The measures taken to ensure sample security.	Core was placed in wooden core boxes close to the drill rig by the drilling contractor. The core was collected daily by the drilling contractor and delivered to the secure core logging facility on the Ming Mine site. Access to the core logging facility is limited to FireFly employees or designates.
Audits or reviews	The results of any audits or reviews of sampling techniques and data.	<ul> <li>An audit and review of sampling techniques and data was conducted as part of NI-43-101 resource estimation by independent consultants WSP in 2018. It is WSP's opinion that the drilling, sampling and logging procedures put in place by Rambler met acceptable industry standards and that the information can be used for geological and resource modelling.</li> </ul>





Section 2 - Reporting of Exploration Results (Criteria in this section apply to all succeeding sections)

Criteria	JORC Code explanation	Commentary
Mineral tenement and land tenure status	<ul> <li>Type, reference name/number, location and ownership including agreements or material issues with third parties such as joint ventures, partnerships, overriding royalties, native title interests, historical sites, wilderness or national park and environmental settings.</li> <li>The security of the tenure held at the time of reporting along with any known impediments to obtaining a license to operate in the area.</li> </ul>	<ul> <li>FireFly owns a mineral land assembly consisting of one map-staked mineral license (023175M) and two mining leases (141L and 188L) totalling 955.4 ha and registered in the name of FireFly Metals Canada Limited, a wholly owned subsidiary of FireFly Metals Limited. All of these mineral lands are contiguous and, in some cases, overlapping and are located in the area of the former Ming and Ming West mines. In early 2015 the mineral license 023175M replaced the original license 014692M by claim reduction as requested by Rambler. All lands are in good standing with the Provincial Government, and FireFly is up to date with respect to lease payments (for leases) and required exploration expenditure (for licenses).</li> <li>FireFly holds all the permits required to operate the Ming Mine.</li> </ul>
Exploration done by other parties	<ul> <li>Acknowledgment and appraisal of exploration by other parties.</li> </ul>	<ul> <li>Ming Mine Early History: Auriferous sulphides and copper was found in the area in 1905 by Enos England.</li> </ul>
		The Main Mine sulphide zone was found in 1935 about 600ft north of the Enos England discovery. In 1940, the Newfoundland government drilled eighteen diamond drill holes totalling 5,000ft.
		<ul> <li>An airborne electromagnetic survey was flown from 1955 to 1956.</li> </ul>
		The Ming Mine was discovered in 1970 by a helicopter borne AEM system. A large low grade stringer type copper deposit was later discovered in the footwall 300ft to 500ft below the Ming orebody during mining operations and delineated by thirty-six diamond drill holes. Mining ceased at the Ming Mine in 1982 because of low copper prices.
		<ul> <li>In 1988, the property was awarded to the Rambler Joint Venture Group (a Consortium of Teck Exploration, Petromet Resources Ltd, and Newfoundland Exploration Company Ltd). Exploration consisted of ground geophysics and soil geochemistry, resulting in discovery of the Ming West deposit. Forty-eight diamond drill holes (25,534ft) were completed</li> </ul>
		<ul> <li>Altius Minerals Corporation: Under the terms of an option to purchase agreement with Ming Minerals, Altius conducted exploration on the Rambler property in 2001, 2003, and 2004. In 2001, a lithogeochemical program was initiated to chemically fingerprint rocks of the hanging wall and footwall to the sulphide deposits.</li> <li>Rambler Metals and Mining PLC: Rambler Metals</li> </ul>
		<ul> <li>Rambler Metals and Mining PLC: Rambler Metals and Mining is a UK-based company listed on</li> </ul>



Criteria	JORC Code explanation	Commentary
		London's Alternate Investment Market (AIM). Rambler held a 100% interest in the Ming property and between 2005 and 2023 and conducted a multi-phase diamond drilling program consisting of surface drilling, directional drilling, and underground delineation drilling. A total of 220,704m from 1,365 diamond drill holes were completed by Rambler. Between 2012 and 2022 the Ming mine produced 3Mt at 1.86% Cu and 0.71 Au for total of 55Kt of copper and 68Koz of gold.
		<ul> <li>The Ming mine was placed on care and maintenance in February 2023.</li> </ul>
		<ul> <li>In October 2023, AuTECO Minerals Ltd (now FireFly Metals Ltd) acquired the project from administration.</li> </ul>
		<ul> <li>FireFly conducted drilling to test down plunge extent of VMS lodes.</li> </ul>
		<ul> <li>An underground exploration drive is in progress to allow further drilling at more favorable drill angles.</li> </ul>
Geology	Deposit type, geological setting and style of mineralisation.	• The Green Bay project is a Noranda-type Volcanogenic Massive Sulfide (VMS) hosted by Cambrian-Ordovician metavolcanic and metasedimentary rocks of the Pacquet Harbour Group. The style of mineralization, alteration, host rock, and tectonism most closely resembles other VMS deposits throughout the world. The deposit consists of several individual massive sulphide lens and their underlying stockwork zones. It is thought that the stockwork zone represents the near surface channel ways of a submarine hydrothermal system and the massive sulphide lens represents the accumulation of sulphides precipitated from the hydrothermal solutions, on the sea floor, above and around the discharge vent. The Ming deposits are polymetallic (Cu, Au, Ag ± Zn) massive sulphides that occur along the flank of a felsic dome. The Ming deposits have undergone strong deformation and upper greenschist to amphibolite facies metamorphism. The massive sulphide bodies are now thin and elongate down the plunge of the regional lineation (30-35°NE). Typical aspect ratios of length downplunge to width exceed 10:1, and the bodies exhibit mild boudinage along the plunge. The foot wall stock work comprises mainly of quartz-sericitechlorite schist, which hosts disseminated and stringer pyrite and chalcopyrite with minor sphalerite, galena, and pyrrhotite with locally significant gold contents that could represent a discordant stockwork stringer feeder zone. The mineralization is crosscut by younger mafic dykes.



Criteria	JORC Code explanation	Commentary
Drill hole Information	A summary of all information material to the understanding of the exploration results including a tabulation of the following information for all Material drill holes:  Beasting and northing of the drill hole collar  Belevation or RL (Reduced Level – elevation above sea level in meters) of the drill hole collar  Belevation diple collar  Belevation diple and interception depth  Belevation of this information is justified on the basis that the information is not Material and this exclusion does not detract from the understanding of the report, the Competent Person should clearly	Refer to Appendix B in this release
Data aggregation methods	<ul> <li>explain why this is the case.</li> <li>In reporting Exploration Results, weighting averaging techniques, maximum and/or minimum grade truncations (eg cutting of high grades) and cut-off grades are usually Material and should be stated.</li> <li>Where aggregate intercepts incorporate short lengths of high-grade results and longer lengths of low-grade results, the procedure used for such aggregation should be stated and some typical examples of such aggregations should be shown in detail.</li> <li>The assumptions used for any reporting of metal equivalent values should be clearly stated.</li> </ul>	<ul> <li>All drill hole intersections are reported above a lower cut-off grade of 1% copper or 0.5g/t gold. A maximum of 6m of internal waste was allowed.</li> <li>For samples of varying lengths a length-weighted average is applied for the reported intersection. The formula is (Σ(Cu grade % x sample length)/Total Interval Width). The weighted average of the intersection must exceed the cutoff grades stated above. Minimum sampling interval of 0.5m is enforced. Geological contacts are enforced in sampling and frequently provide boundaries for intersections due to grade associated with varying lithotypes. Maximum internal dilution of 6m below the cut-off grade is incorporated into the reported intersections, stopping smearing of narrow high grades over broad distances. Consideration is also given to potential minimum mining widths as part of the test for prospects of eventual economic extraction.</li> <li>An example of the calculation is from hole MUG24_060, from 191.7m:  Sample 1: Length - 0.5m; Grade - 1.8% Cu  Sample 2: Length - 1.05m; Grade - 2.02% Cu  Sample 3 Length - 1.05m; Grade - 2.42% Cu  Sum of Lengths / Intersection width - 3.35m  Intersection grade is:  ((0.5x1.8) + (0.75x0.08) + (1.05x2.02) + (1.05x2.42))/3.35 = 1.68%</li> </ul>



Criteria	JORC Code explanation	Commentary
		The competent person determined to include of the 0.75m @ 0.08% Cu in the intersection because in a mining scenario, it is unlikely that this internal dilution could be separated.
		<ul> <li>Metal equivalents for the drilling at the Green Bay Project have been calculated at a copper price of US\$8,750/t, gold price of US\$2,500/oz, silver price of US\$25/oz and zinc price of \$2,500/t. Individual grades for the metals are set out at Appendix B of this announcement.</li> </ul>
		<ul> <li>The following metallurgical recovery factors have been applied to the calculation of metal equivalents:</li> </ul>
		<ul><li>Copper: 95%</li><li>Gold/Silver: 85%</li><li>Zinc: 50%</li></ul>
		<ul> <li>Recovery factors applied are based on historical processing of Ming ore at Nugget Pond and future processing plant configurations based on historical metallurgical test work</li> </ul>
		<ul> <li>It is the Company's view that all elements in the copper equivalent calculation have a reasonable potential to be recovered and sold.</li> </ul>
		<ul> <li>Copper equivalent was calculated based on the formula CuEq(%) = Cu(%) + (Au(g/t) x 0.82190) + (Ag(g/t) X 0.00822) + (Zn(%) x 0.15038)</li> </ul>
Relationship between mineralisation	<ul> <li>These relationships are particularly important in the reporting of Exploration Results.</li> </ul>	<ul> <li>All intersections reported in the body of this release are down hole, however they approximate the true thickness of mineralisation.</li> </ul>
widths and intercept lengths	<ul> <li>If the geometry of the mineralisation with respect to the drill hole angle is known, its nature should be reported.</li> <li>If it is not known and only the down hole lengths are reported, there should be a</li> </ul>	<ul> <li>The majority of the drill holes in the database are drilled as close to orthogonal to the plane of the mineralized lodes as possible. A number of drill holes have intersected the mineralisation at high angles.</li> </ul>
	clear statement to this effect (eg 'down hole length, true width not known').	Only down hole lengths are reported.
Diagrams	<ul> <li>Appropriate maps and sections (with scales) and tabulations of intercepts should be included for any significant discovery being reported These should include, but not be limited to a plan view</li> </ul>	<ul> <li>Maps and sections are included in the body of this release as deemed appropriate by the competent person.</li> <li>Plan view of drill holes reported in this release is presented at Figure 7 following this table.</li> </ul>
	of drill hole collar locations and appropriate sectional views.	presented at rigure 7 following this table.
Balanced reporting	<ul> <li>Where comprehensive reporting of all Exploration Results is not practicable, representative reporting of both low and high grades and/or widths should be practiced to avoid misleading reporting of Exploration Results.</li> </ul>	All significant assays (above a 1% copper or 0.5g/t gold cut-off and containing a maximum of 6m of internal waste) received from the current drill program have been reported in Appendix B.





Criteria	JORC Code explanation	Commentary
Other substantive exploration data	Other exploration data, if meaningful and material, should be reported including (but not limited to): geological observations; geophysical survey results; geochemical survey results; bulk samples – size and method of treatment; metallurgical test results; bulk density, groundwater, geotechnical and rock characteristics; potential deleterious or contaminating substances.	<ul> <li>Appropriate plans are included in the body of this release.</li> <li>Underground Downhole Electromagnetics (DHEM) was completed by Southern Geoscience &amp; Eastern Geophysics Ltd</li> <li>The TX surface loop size was lkm x lkm</li> <li>See Table 1 Section 1 for further details</li> </ul>
Further work	<ul> <li>The nature and scale of planned further work (e.g. tests for lateral extensions or depth extensions or large-scale stepout drilling).</li> <li>Diagrams clearly highlighting the areas of possible extensions, including the main geological interpretations and future drilling areas, provided this information is not commercially sensitive.</li> </ul>	<ul> <li>FireFly will be conducting drill testing of additional mineralisation as well as step out drilling of existing lodes to further enhance the resources quoted in this release. More information is presented in the body of this report.</li> <li>Diagrams in the main body of this release show areas of possible resource extension on existing lodes. The Company has commenced mining an exploration drive to enable effective drill testing of down plunge extensions.</li> </ul>

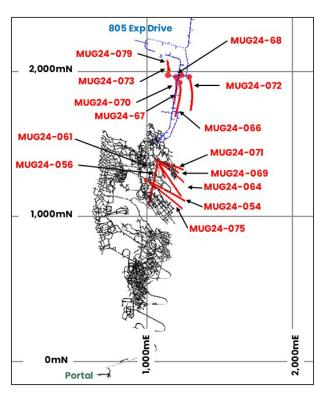


Figure 7: Plan view of drilling in this release. Collar locations are denoted by red circles.

